#### Check for updates

#### **OPEN ACCESS**

EDITED BY Norman Sempijja, Mohammed VI Polytechnic University, Morocco

#### REVIEWED BY

Lorenzo De Vidovich, University of Trieste, Italy Vladislav Kruchinsky, Moscow State Institute of International Relations, Russia

\*CORRESPONDENCE James Chakwizira 26878208@nwu.ac.za

#### SPECIALTY SECTION

This article was submitted to Cities in the Global South, a section of the journal Frontiers in Sustainable Cities

RECEIVED 07 March 2022 ACCEPTED 14 December 2022 PUBLISHED 13 January 2023

#### CITATION

Chakwizira J (2023) Reconfigured securityscapes in Louis Trichardt: Possibilities, limitations, and contradictions. *Front. Sustain. Cities* 4:891215. doi: 10.3389/frsc.2022.891215

#### COPYRIGHT

© 2023 Chakwizira. This is an open-access article distributed under the terms of the Creative Commons Attribution License (CC BY). The use, distribution or reproduction in other forums is permitted, provided the original author(s) and the copyright owner(s) are credited and that the original publication in this journal is cited, in accordance with accepted academic practice. No use, distribution or reproduction is permitted which does not comply with these terms.

# Reconfigured securityscapes in Louis Trichardt: Possibilities, limitations, and contradictions

#### James Chakwizira\*

Department of Urban and Regional Planning, North West University, Potchefstroom, South Africa

Insecurity, violence, and xenophobia manifest at different geographic scales of the South African landscape threatening to compromise, reverse, derail, and contradict the envisaged democratic processes and gains in the country. Since the dawn of the new democracy in 1994, the South African landscape has witnessed surges of different scales of violence, protests, riots, looting, criminality, and vigilantism in which question marks have been raised with respect to the right to the city or urban space and the right to national resources and opportunities, i.e., access, use, distribution and spread of social, economic, environmental, and political resources and benefits. Louis Trichardt is a small rural agricultural town located in the Makhado municipality of Vhembe District in Limpopo Province, South Africa. In the study, this town is used as a securityscapes lens of analysis to explore urban conflict and violence. The relative importance index (RII) was used to measure the barriers and solutions to advance safe neighborhoods' settlements and built environment areas in the study area. In this way, issues influencing the performance of reconfigured securityscapes in Louis Trichardt were explored by highlighting how new town neighborhood securityscape initiatives and activities are contributing to space, place, and culture change management transitions. The discussion pressure and pain points revolve around the widening societal inequalities, deepening poverty, influx of (II)legal migrants and migrant labor, lingering xenophobia, and failure to embrace the otherness difficulties in the country. Findings highlight the options for urban (in)security, social (in)justice, and (re)design in post-colonies possibilities, limitations, and contradictions of securityscapes in (re)configured spaces of Louis Trichardt. Policy and planning proposals to improve safety and security spatial logic and innovation are explored. The critical role of community and local neighborhood watch groups in complementing state security and private registered security systems is one way of tackling this matter.

#### KEYWORDS

securityscapes, spatial land uses, (re)configured spaces, neighborhoodscapes, (II)legal migrants, Louis Trichardt

### 1. Introduction and background

In South Africa and with respect to decolonized African architecture and engineering feats in the built environment, ancient, indigenous, and vernacular architecture and designs highlight that historically and traditionally, the South African home has always been heavily securitized enclosures and developments, i.e., in terms of livestock (e.g., kraal and laager), symbolic of identity, territoriality, protection, pride, wealth, and investment among other considerations. This is not surprising as since civilization began, human beings have always been concerned about safety, security, and, by extension, crime. This was either in the form of defining space as a home-be it a cave or an enclosure-or a shelter structure constructed of either wood, grass, mud, or stone. This phenomenon has not completely disappeared but still exists in advanced forms of human livingscapes as reflected in modern and advanced construction and building forms and architectural styles. In a rapidly urbanizing world, there is a growth in concerns about a perceived deterioration in the sense of community due to a heightened fear of crime and violence (Agbola, 1997; Owusu et al., 2015; Frimpong, 2016; Glebbeek and Koonings, 2016). A discernible twist in the urbanization processes and identifiable trends in the Global South is the portrait of segmentation and fragmentation that is mirrored in terms of uneven allocation, distribution, and access to housing, infrastructure, transportation, and opportunities in space, time, and scale. This (sub)structure creates vulnerabilities and cracks that act as urban dividend platforms for safety, security, and crime from both positive and negative perspectives. The interplay of these realities and conditions presents challenging crime, safety, and security matters for post-apartheid South African cities and towns, which have been labeled "divided," "fragmented," and "broken" (Todes et al., 2002; Harrison and Huchzermeyer, 2003; Watson, 2009; Nightingale, 2012; Turok, 2013; Van Wyk and Oranje, 2014; Nel, 2016; Chakwizira et al., 2018a,b, 2021; Bank, 2019; Potts, 2020). As a sequel to these underlying spatial structure and organization inefficiencies, different sectors of the city are occupied by different social status groups that exhibit differences and diversity in livelihood styles, including the quality of urban environments (Glebbeek and Koonings, 2016).

In both developed and developing countries, such as South Africa, the safety and security narrative is a priority action area (Jürgens and Gnad, 2002; Landman and Koen, 2003; Snyders and Landman, 2018). One response to this phenomenon has been the emergence and rise of "gated communities" and "enclosed neighborhood" as a mechanism to prevent and control crime, violence, and incivility (Landman, 2000; Landman and Koen, 2003; Lemanski, 2006; Dlodlo et al., 2015; Wang et al., 2016, 2019; Breetzke, 2018; Pridmore et al., 2019). These responses are partly explained by inadequate state and safety systems in place meant to protect property and citizens (Atkinson and Flint, 2004; Blandy, 2018; Branic and Kubrin, 2018; Atkinson and Ho, 2020; Ehwi, 2021; Morales et al., 2021). In these neighborhoods and precincts, the urban residents redefine urban spatial structure from territorial inclusion to controlled territories of exclusion, segregation, fragmentation, and gentrification. The steering mechanisms used to achieve the needs and aspirations of the "new enlarged homes and communities" are neighborhood enclosures, neighborhood patrol, vigilantes, private security or corporate guards, installation of closed-circuit television (CCTV) cameras, mob action, and "jungle justice" (Karreth, 2019; Kurwa, 2019; Landman, 2020; Makinde, 2020; Quraishi, 2020; Smith and Charles, 2020; Thuku, 2021). Ballard (2005) argued that individuals, groups, and communities can respond through either alone or a combination of assimilation, emigration, semigration, or integration. In criticism, the author has labeled this as the privatization of apartheid and the "diabolical project of creating Europe in Africa" (Ballard, 2005; Furtado, 2022). In Durban, Kalina et al. (2019) highlighted the phenomenon of securitization as a tool for the on-going privatization of public space, which is done at the expense of excluding urban poor citizens. This worldwide phenomenon is not only peculiar to South Africa (Frühling and Cancina, 2005; Lemanski, 2006; Maguire et al., 2017; Rukus et al., 2018; Adugna and Italemahu, 2019; Karreth, 2019; Thuku, 2021). Indeed, urban space is a contested space, and if one adds the right to the city discourse, crime, safety, security, and, at times, violence are used as the instruments in (re)producing and (co)production of spatial enclaves of crime, safety, and security. A subtle but significant characteristic of urban areas is that the demographic density of cosmopolitan people and cultures creates an urban mesh environment in which the (in)visibility and mobility of human and spatial impact of crime, safety, and violence is high, complex, and difficult to extricate (Glebbeek and Koonings, 2016). Crime, safety, (in)security, and violence have been picked in literature as a "system of systems" in urban spatial (re)differentiation and (re)stigmatization in which poverty, exclusion, urban deprivation, and cultural "othering" feature strongly but acknowledgment is provided that these matters represent hard and difficult conversation areas (Leeds et al., 2008; Davis, 2012; Millie, 2012; Milliken, 2016; Salahub et al., 2018). Navigating these urban spatial (re)production, environmental design, and planning matters requires an expanded window of understanding, including exploring the changing and shifting nature of urbanscapes, streetscapes, and neighborhoodscapes if sustainable, comprehensive, and integrated solutions are to be attempted.

While many studies exist from across Africa and South Africa that investigated the social, economic, political, environmental, and physical narrative on safety, security, and crime in urban neighborhoods, no study to date has sought to explore how securityscapes have evolved and (re)shaped neighborhoods in small rural agricultural towns

as represented by Louis Trichardt, Limpopo province, South Africa. Generally, the most prevalent crimes are contact crimes (assault), shoplifting, and commercial crime. In residential and industrial neighborhoods, the most reported crimes are burglary and stock theft. These crimes happen within a context in which there are several police stations and satellite stations in Makhado local municipality, namely, Police Stations (Louis Trichardt), South African Police Service (SAPS)-Saamboubrug, SAPS-Makhado, Vleifontein Police Station, SAPS-Dzanani, SAPS-Mara, SAPS-Levubu, SAPS-Watervaal, SAPS-Vuwani, SAPS-Tshitale, SAPS-Tshilwavhusiku, and SAPS-Waterpoort. Although this study acknowledges the contributions thereof of previous studies in terms of the architecture of fear, the creation of "walled cities and neighborhoods," "enclosures within enclosures," "perpetuation of gentrification and socio-economic spatial fragmentation," and "the conceptual understanding and application of the framework of crime prevention through environmental design" (CPTED), the full-cycle application and context issues analysis can never be exhausted in addition to this being limited in the proposed study area (Agbola, 1997; Coetzer, 2003, 2011; Makinde, 2014, 2020; Glebbeek and Koonings, 2016; Landman, 2020). Consequently, studies that seek to further contribute to the changing and shifting urban landscape as motivated by society's response to safety, security, and crime threats and risks in terms of architectural home (re)design, information communication technologies (ICT) and standard engineering and construction safety systems, gated communities, and semi-public spaces are very important (Makinde, 2020). This study, therefore, sought to achieve the following objectives: (1) to understand the knowledge of the crime, safety, and security in Louis Trichardt, a new town as perceived and described by the people who live in the area; (2) to discuss the crime, safety, and security streetscapes and neighborhoodscapes barriers to safe neighborhoods' settlements and built environment areas in the study area; and (3) to explore solutions of advancing safe crime, safety, and security streetscapes and neighborhoodscapes in Louis Trichardt town.

Located 113 km from the Beitbridge border post, the town offers a hedge against border town constraints but at the same time is not immune from the border post geography securityscapes issues of crime and security, cross-border trading (in)formalities, and (in)competitiveness discourses. Table 1 presents a trend analysis of crime statistics in Louis Trichardt (Makhado), during the period 2006–2020.

A spatial increase and spike in crime have been witnessed in Louis Trichardt (refer to Table 1). This is perceived as partly linked to an increase in *"illegal*" migrants, inadequate employment, entrepreneurship, and job opportunities, as well as the spatial geography, environmental design, and planning inequalities in the town, thus creating tensions and contradictions to safe streetscapes and neighborhoodscapes with implications for spatial land-use securityscapes in the town.

# 2. Research methods

This qualitative study is based on a case study of a new town residential suburb, Louis Trichardt, Limpopo Province, South Africa. This section covers the description of the case study; qualitative research method, questionnaire structure, and analysis procedure; data sources accessed and analyzed; and data analysis and method procedure.

## 2.1. Description of case study

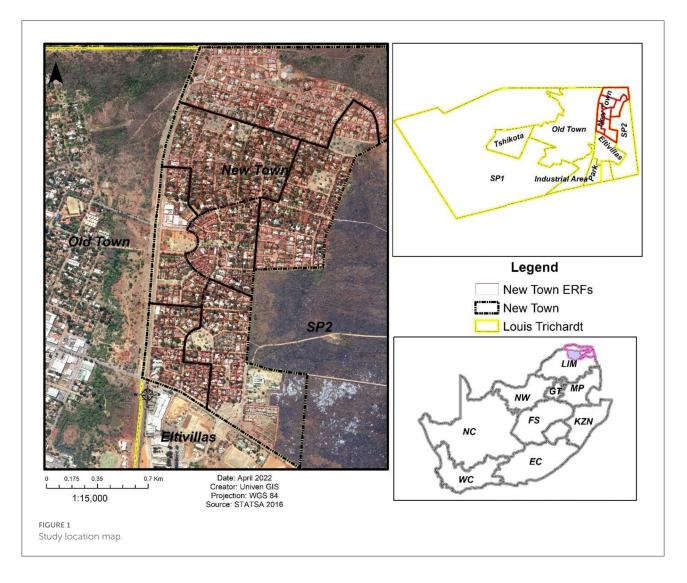
Louis Trichardt town is a small rural agricultural town that is well-known for agricultural products such as litchis, bananas, mangoes, and nuts. The town is located at the foot of the Soutpansberg mountain range, Limpopo Province, South Africa. Louis Trichardt is the center of the Makhado Local Municipality, occupying a land area of  $\sim$ 7,605.06 km<sup>2</sup> (or 760,506 hectares) and is populated by  $\sim$ 516,031 residents. The national road (N1) cuts through the town. Louis Trichardt is located 437 km from Johannesburg and 113.3 km from the Zimbabwean border at Beitbridge. The major residential suburbs that surround Louis Trichardt are Vleifontein, Elim, Tshikota, Madombidzha, and Makhado Park. Figure 1 presents the study location map.

This research was conducted in Louis Trichardt, New Town residential areas (Figure 1), Limpopo Province, for a variety of reasons. This small rural agricultural town was selected as it recently experienced a surge in crime and security in unemployment (36.7%), poverty (45.4%), proximity to the Musina border, and a perceived increase in the number of illegal or undocumented migrants from countries located to the north of South Africa's borders. In addition, Louis Trichardt has several active neighborhood watch groups that are integrated with the SAPS. These community policing neighborhood watch groups conduct(ed) jointly and severally night patrols to minimize crime and security concerns in the Town. In terms of interviewing key informants, the snowball sampling method was utilized. This method is very helpful in approaching a population that is not readily available such as typical of the safety, security, and safety value chain and systems (Perez et al., 2013; Alvi, 2016). The participants were asked to rate the extent to which each of the crime, safety, and security neighborhood barriers affected the neighborhoodscapes as well as to make suggestions on possible solutions in advancing safe neighborhoods' settlements and built environment areas in Louis Trichardt town using a five-point Likert scale. The reliability of multiple Likert scale questions was measured using Cronbach's alpha. The Cronbach's alpha ( $\alpha$ ) value obtained using SPSS version 27 was 0.81, indicating a high level of internal consistency for the scale.

TABLE 1	Trend analysis	of crime in	Makhado	(2006-2020).
---------	----------------	-------------	---------	--------------

Crime type	2006	2007	2008	2009	2010	2011	2012	2013	2014	2015	2016	2017	2018	2019	2020	Total	Mean
Robbery common	99	69	65	62	42	59	47	59	77	53	56	37	48	50	26	849	56.60
Malicious damage to property	197	152	127	104	93	69	112	113	100	93	121	151	128	88	69	1,717	114.47
Total property-related crimes	642	523	384	383	480	455	642	671	727	776	976	815	655	480	522	9,131	608.73
Burglary residential - High density areas	156	118	109	129	118	113	169	167	173	205	240	208	190	106	92	2,293	152.87
Burglary residential - Low and medium density areas	266	222	159	154	204	191	232	307	282	316	454	352	269	229	302	3,939	262.60
Theft of motor vehicle and motorcycle	18	21	26	17	26	30	27	20	29	27	35	36	34	24	21	391	26.07
Theft out of or from motor vehicle	195	154	79	74	110	99	178	152	200	188	215	196	140	106	89	2,175	145.00
Illegal possession of firearms and ammunition	9	11	10	3	2	4	7	12	7	30	22	11	21	27	24	200	13.33
Drug-related crime	68	51	47	63	44	66	106	136	136	229	277	376	356	252	20	2,227	148.47
General theft	567	488	403	409	365	343	433	482	428	408	429	450	378	312	330	6,225	415.00
Commercial crime	101	125	72	80	94	74	84	94	117	135	158	196	155	106	108	1,699	113.27
Shoplifting	276	243	209	276	219	192	263	209	169	120	163	144	133	112	147	2,875	191.67
Robbery carjacking	5	4	1	4	8	2	3	0	1	9	11	7	7	4	5	71	4.73
Robbery track hijacking	0	0	0	0	0	3	1	0	0	0	0	0	1	1	0	6	0.40
Robbery residential	1	5	5	9	11	7	13	5	23	38	53	22	37	22	23	274	18.27
Robbery business	0	1	3	4	12	8	8	15	26	17	38	34	24	29	20	239	15.93
Kidnapping	2	1	0	0	4	1	0	3	2	8	6	4	2	1	0	34	2.27
Total	2,602	2,188	1,699	1,771	1,832	1,716	2,325	2,445	2,497	2,652	3,254	3,039	2,578	1,949	1,798	3,4345	2,289.67
Mean	153.06	128.71	99.94	104.18	107.77	100.94	136.77	143.82	146.88	156.00	191.41	178.77	151.65	114.65	105.77	2,020.30	134.69

Source: ISS Crime Hub, Accessed 3 March 2022. https://issafrica.org/crimehub/facts-and-figures/local-crime.



# 2.2. Qualitative research method, questionnaire structure, and analysis procedure

A qualitative research methodology approach was used in seeking to explore the study's research aims and questions. Qualitative research methodology offers the advantages that it is in the research paradigm that argues that human–environmental behavior and interactions cannot be understood and studied outside the context of an individual's daily life and lived experiences (Low, 2003, 2008a,b, 2009, 2017; Salcedo, 2003).

Qualitative interviews were carried out with key informants who were leaders and had lived and experienced the urban environmental conditions of the study area for at least a minimum of 3 years. The purposive selection of the key informants enabled the collection of detailed data and information on the urban crime, safety, and security conditions of the study area (Babbie, 2001, 2020; Wagenaar and Babbie, 2001). In addition, qualitative approaches are viewed as an ethically sensitive way of conducting research (Minichiello et al., 2008). Overall, this method enabled "access to, and an understanding of, activities and events which [could not] be observed directly by the researcher" (Minichiello et al., 2000, p. 70; Quintal, 2006; Minichiello et al., 2008).

In addition to the two five-point Likert scale questions, an open-ended question schedule was developed to examine the issues central to the research questions (Minichiello et al., 2000, p. 65). The questions were related to (1) the safety, security, and crime experiences of living in the residential community; (2) initiatives and possible solutions to addressing safety, security, and crime experiences in the study area; and (3) any ideas or suggestions for improving the environmental conditions in the study area.

These open-ended questions helped to complement, confirm, and triangulate the data and information sources with respect to the two five-point Likert scale central questions.

Given the sensitivity and nature of the study, the key informants were approached through contacts making use of the snowball sampling technique. Random approaches on matters linked to safety, security, and crime could have aroused suspicion, thereby causing distress, discomfort, and/or lack of cooperation.

A thematic content analysis of the research findings was conducted, with each transcript being coded according to the identified themes (Low, 2003). Thematic coding made it possible to explore the following issues: (1) respondents lived experiences and perception of safety, security, and crime in the study area; (2) exploring a chronology of measures, strategies, and actions adopted by the residents in response to perceptions of safety, security, and crime in their residential neighborhood; and (3) discussing ideas and potential solutions to fighting the perceived forms of safety, security, and crime in the neighborhood.

### 2.3. Data sources accessed and analyzed

Four data sets were accessed to explore security statistics in the study area. First, the Makhado Integrated Development Plan (IDP) from 2015-2022 documents were accessed and analyzed. These documents were reviewed with the aim to understand and explore trends with respect to the theme of crime, safety, and security. The interest was to establish whether the theme remained a key theme and a significant priority intervention area. Second, the Crime and Security SAPS databases were reviewed. This database was accessed from 2015 to 2022 with the purpose to understand the trends and major forms of crime, safety, and security matters in South Africa, Limpopo province, and Louis Trichardt in particular. Third, the Institute for Security Studies (ISS) crime statistics databases were reviewed, focusing on extracting crime statistics for the study area. Finally, the Crime and Justice Hub (https://issafrica.org/crimehub) was also accessed and reviewed, with a focus on crime statistics for the study area. Through this triangulation of data, validity and reliability were ensured. It is also suffice to point out that the databases were complementary and had the same information in the final analysis. What differed is how the data and information are presented and analyzed. The content and thematic analysis of these databases enabled for the better interpretation and analysis of study results and analysis in context.

### 2.4. Data analysis and method procedure

Data obtained were analyzed using frequency, percentage, mean, relative importance index (RII), and ranking. The RII was used to rank barriers to safe neighborhoods' settlements and built environment areas in Louis Trichardt town as well as potential steering mechanisms and inflection points to advance safe neighborhoods' settlements and built environment areas in Louis Trichardt town, using the new town as the case study. The RII computed in this article is adopted from a previous computation in Mbamali and Okotie (2012), which is as follows:

$$RII = \frac{\sum fx}{\sum f} 1/k = \frac{\overline{x}}{k}$$
(1)

where

$$Mean = \overline{x} = \frac{\Sigma fx}{\Sigma f}$$
(2)

Here x = weights given by each participant on a range of 1–5 on the Likert scale (1 = strongly disagree, 2 = disagree, 3 = neutral, 4 = agree, and 5 = strongly agree); f = frequency of respondents' choice of each point on the scale x; and k = maximum point on the Likert scale (in this case, k = 5). The RII computed for barriers to safe neighborhoods' settlements and built environment areas in Louis Trichardt town as well as potential steering mechanism and inflection points to advance safe neighborhoods settlements and built environment areas were ranked in their order of size.

Ranking of the items under consideration was based on their RII values. The item with the highest RII value is ranked first, next, and so on. Interpretation of the RII values is made as follows: if RII < 0.60, the item is assessed to have a low rating; if  $0.60 \leq \text{RII} < 0.80$ , the item is assessed to have a high rating; and if RII  $\geq 0.80$ , the item is assessed to have a very high rating.

# 3. Theoretical framework

This section covers three critical but complementary aspects of the theory and philosophy of securityscapes. This section is dedicated to critically exploring the concept and notion of securityscapes and engaging in a theoretical reflection on the multiple dimensions and perspectives on crime, safety, and security in residential neighborhoods. In addition, the concept of home/house, fear, and security is explored within the purview of environmental, urban design, and spatial planning.

# 3.1. Concept and notion of securityscapes

The concept of a securityscape is linked to the understanding of human (in)securities. It was coined and developed from the original concept of "scapes," originally proposed by Appadurai in 1996 (Appadurai, 1996, 2010; Omurov, 2017). Securityscapes are defined as "imagined individual perceptions of safety motivated by existential contingencies or otherwise theorized as givens of existence (i.e., death, freedom, existential isolation, and meaningfulness)" (Omurov, 2017). Table 2 presents an adapted exploration of Appadurai's (1996) five scapes within the scope of the built environment.

Scapes typologies	Description	Crime, safety, and security discourses
Ethnoscapes	<ul> <li>Migration mobilities (intra-inter), movement and flows of people, goods, and commodities across national borders</li> <li>Exportation and importation of cultures of difference and otherness</li> <li>Adoption, adaptation, and simulation of host countries, neighborhoods, and town cultures</li> </ul>	<ul> <li>Environmental and architectural (re)design and planning</li> <li>Cultural mixing</li> <li>Cultural integration</li> <li>Cultural (re)branding</li> </ul>
Mediascapes	<ul> <li>Modern communication technologies that quickly allow the sharing of localized information globally, as well as how media changes people's imaginations and perceptions</li> <li>The utilization of various forms of mass media as interaction, messaging, knowledge, and information sharing and communication tools and mechanism in an area</li> <li>The assemblage of various images, sounds, and programmes presented by the mass media or through billboards</li> </ul>	<ul> <li>Neighborhood watch groups</li> <li>Community policing</li> <li>Street surveillance</li> <li>CCTV smart security technologies</li> <li>Armed response security and alarm systems</li> <li>Site layout design and architecture</li> <li>Building layout (re)design</li> <li>Infrastructure and barrier hardening</li> </ul>
Technoscapes	<ul> <li>The rapid spread, adoption, and use of emerging technologies in the globalized "village" world</li> <li>The uptake of mechanical technology, e.g., machinery, gadgets, and cars</li> <li>Informational technology, which in its broadest scope involves more virtual technologies involving telecommunications and software</li> </ul>	<ul> <li>Closed-circuit television (CCTV) and "cat eyes"</li> <li>Smart planning and home security technologies</li> <li>Drone technology</li> <li>Industrial Revolutions 4 and 5</li> <li>Mobile communication technologies, e.g., WhatsApp, Messenger, Telegram</li> <li>3D printing</li> <li>Virtual reality and augmented reality</li> <li>Geographic information systems (GIS) and remote sensing (RS) applications</li> </ul>
Financescapes	<ul> <li>Exchange of currencies, stocks, and related commodities</li> <li>Cross-border movement and flow of loans, equities, direct and indirect investments, currencies, and remittances that transcend the power of the nation-state</li> </ul>	<ul> <li>Banks</li> <li>Money transfer companies</li> <li>Money exchange and application transfer</li> <li>Money laundering and smuggling</li> </ul>
Ideoscapes	<ul> <li>Cross fertilization of ideologies of different countries and cultures influence each other</li> <li>Shifting and changing political and ideological beliefs landscapes of people</li> <li>Political discourses of the Enlightenment, e.g., sovereignty, freedom, rights, welfare, representation, and democracy</li> </ul>	<ul> <li>Political ideologies and constitutions</li> <li>Environmental planning and design concepts, models, and paradigms</li> <li>Spatial planning (re)branding</li> <li>Urban area renewal and revitalisation</li> <li>Xenophobia</li> <li>Afrophobia, Afroscepticism, or Anti-African</li> <li>White supremacy</li> </ul>

TABLE 2 Unraveling Appadurai's (1996) five scapes: reduction and application to crime, safety, and security in built environment dimensions.

Sources: Adapted from Appadurai (1996, 2010), Dlodlo et al. (2015), and Omurov (2017).

According to Appadurai (1996), definitions of scapes can be viewed as the conceptual lens with applications to the built environment (refer to Table 1). This can be understood from a perspective that scapes are imaginary transboundary perceptions consisting of "ethnic, cultural, religious, national, political, and other identities" not confined to geographical scales but are subject to globalization drivers such as labor mobility, technology innovation and diffusion, media communication, curation and management, and ideology with regard to individual domestication of the above-mentioned issues (Omurov, 2017). Following Appadurai's concept of "scapes," von Boemcken has attempted a refinement of the definition of securityscapes (Von Boemcken et al., 2018; Von Boemcken, 2019; Von Boemcken and Bagdasarova, 2020). In these studies, the authors highlighted that people have developed both mitigation and adaptation strategies and everyday life behavior linked to perceived and imagined threats and potential solutions. This is achieved via mind mapping and picturing secure and safe streets, neighborhoods, and environments (both

psycho-social and geographical-spatial) for themselves, families, neighborhoods, and communities. From this exercise, one then adjusts attitudes, behavior, movement, and trip pattern (whether conscious or subconscious) to fit and navigate in safe and sustainable living patterns within imagined secure world realms (Omurov, 2017; Boboyorov, 2018; Ismailbekova, 2020; Oestmann and Korschinek, 2020; Paasche and Sidaway, 2021).

In this article, the concept and notion of securityscapes are extended to apply to the concept of streetscapes, blockscapes, and neighborhoodscapes. In this regard, streetscapes, blockscapes, and neighborhoodscapes are conceived and viewed as multiple and differentiated dynamic, changing, and shifting scale dimensioned; safety, security, and crime imagined; and related imaginations and practices that individuals, communities, and organizations adopt in seeking to show and make their environments safe from crime and violence. This incorporates the concept of "riskscapes," which is defined by Müller-Mahn et al. (2018) as an assemblage of local practices for managing risks quite, irrespective of the "discourses of danger" articulated within the "ideoscape" of the town, neighborhood, or nation-state (Lemanski, 2006; Müller-Mahn et al., 2018).

# 3.2. Theoretical synthesis on crime, safety, and security in residential neighborhoods

Table 3 presents a schematic tabular representation of safety, security, and crime theoretical groundings.

The intersection of crime, safety, and security highlights the multidimensional, multidisciplinarity nature of the crime, safety, and security adaptive complex "system of systems" (refer to Table 3). At the same time, interventions and initiatives to address the challenge are innumerable, but these measures and efforts can never be perfect or complete. Although safety, security, and crime can be reduced, it is debatable whether all risks can be completely wiped off in an area. Safety and its antithesis of unsafe are, therefore, conceived and viewed as important and intriguing concepts (Wilson and Kelling, 1982, 1989; Lawanson et al., 2013; Farinmade et al., 2018; Iliyasu et al., 2022). Makinde (2020) highlighted that although increased safety precautions may alleviate the resident's fears, upgrades and alterations to the physical environment can introduce visual cues that may intensify concerns about neighborhood crime, safety, and security in other people as well as give highrisk signals to attract criminals to such highly "protected and defended" properties. It is also interesting to note that the need for a more reassuring police presence in the community is highlighted as part of the solution (Millie and Herrington, 2005; Millie, 2010, 2012, 2014; Millie and Wells, 2019). Millie's "reassurance policing" is an approach to encourage positive encounters between the police and the public, thereby fostering greater police presence, visibility, and accessibility (Povey, 2001; Millie, 2012; Oh et al., 2019; Park et al., 2021; Aston et al., 2022).

# 3.3. Linking security, urban design, and spatial planning

Linking security, urban design, and spatial planning is one critical cornerstone to building sustainable and friendly urban environments. In seeking to explore how security, urban design, and spatial planning are interrelated and interconnected, there is a need to revisit the notions and concepts of security, urban design, and spatial planning. Such reconceptualization seeks to locate the home/house as the first unit of security, urban design, and spatial planning, while the community is an invisible open enclosure of the extended aggregated values and standards of the home/house security, urban design, and spatial planning regimes. In this analysis, three typologies of security, urban design, and spatial planning emerge (1) home/house security, urban design, and spatial planning (i.e., *micro* site unit location, design, and architectural offerings); (2) neighborhood security, urban design, and spatial planning (i.e., *meso* block and street landscape, layout and block design, and sense of place characteristics); and (3) the residential suburb community security, urban design, and spatial planning (i.e., the *macro* township or suburb or suburban security, design concept and spatial structuring form, and structure and arrangement). These three levels of the concept of home, house, street blocks, and neighborhood cascading to the township or city-wide spatial structure represent the hierarchy of security, urban design, and spatial planning complexities that operate as a "system of systems" in either promoting safe urban environments or not.

In exploring the relationship further, a home/house is defined by the Oxford dictionary as "the place where a person (or family) lives; one's dwelling place, e.g., a specific house, apartment, etc." The concept of the home can be expanded to include the extended home/house (the neighborhood, the suburb, the town, and community, as well as other environments that we identify as home, e.g., spatial area or region or province of origin) and is, therefore, viewed as symbol-laden. A home encompasses the following attributes: resting place, place of peace and security, love and belonging, recovery and social ties and bonding, inspiration, and identity, among other aspects (Appleyard, 1979a,b). The home, therefore, embodies the familiar place in which residents are comfortable and feel at ease. In addition, the home nests a place identity through the medium of a location that one perceives as "theirs, ours" and acts as a symbol of self-identity, consciousness, ownership, possession, and inheritance (Marcus, 1976, 1997, 2006; Low, 2008a,b; Argandoña, 2018; Smith, 2018; Akesson and Basso, 2022). The term "fear (of crime, safety, and security plus)" was coined by Lemanski (2006) in recognition that fear of crime, safety, and security is related to much wider processes than just crime and violence. Various studies corroborate that "fear (of crime, safety, and security plus)" does not match the actual risk of victimization (Valentine, 1989, 2016, 2022; Valetine, 1992; Beck and Willis, 1995; Beck and Chistyakova, 2002; Beck and Robertson, 2003; Eugene et al., 2003; Buus, 2009; Eagle, 2015; Beck, 2019; Hughes, 2022). Oftentimes, the fear of crime, safety, and security plus masks broader and deeper fears (Judd, 1994, 2004; Samuels and Judd, 2002; Judd et al., 2005; Jalili et al., 2021). In South Africa, these deeper and broader fears include the presence of other races/ethnicities/nationalities in proximity, fear of "otherness," fear of changes (at a national, provincial, and local scale), and fear of uncertain future for oneself and one's family (Schuermans, 2016; Blandy, 2018; Masuku, 2018; Yates and Ceccato, 2020). In this regard, Lemanski (2006) highlighted that the label "fear of crime, safety, and security plus" can be viewed as the explanation for deeper fears of change and racial difference.

Meanwhile, a *community* is defined as "an interacting population of various kinds of individuals in a common

Concept and notion	Purpose	Implications for policy, planning, and design
Site layout and housing architectural design and style	<ul> <li>Security measures that are designed to deny access to unauthorized personnel (including attackers or even accidental intruders) from physically accessing a building, facility, resource, or stored information</li> <li>Guidelines and guidance on how to design structures to resist potentially hostile acts</li> </ul>	<ul> <li>Zoning laws, by-laws, and regulations</li> <li>Building lines</li> <li>Setbacks</li> <li>Elevations</li> <li>Orientation</li> </ul>
Physical safety	<ul> <li>Locked doors and windows</li> <li>Strong walls, door locks, and safes</li> <li>Multiple layers or skins of barriers</li> <li>Armed security guards</li> <li>Guardhouse placement</li> <li>Restricting physical access by unauthorized people (commonly interpreted as intruders) to controlled facilities</li> <li>Limiting access within a facility and/or to specific assets, and environmental controls to reduce physical incidents such as fires and floods</li> <li>Using key cards/access badges</li> <li>Intruder alarms and CCTV systems</li> </ul>	<ul> <li>Adaptive designs</li> <li>Flexible designs</li> <li>Resilient designs</li> <li>Disaster risk profiling, management, and planning</li> <li>Safety costs to property owners/residents</li> <li>Safety costs to state/government</li> <li>Full-cycle safety, security, and crime analysis</li> <li>Integrated safety, security, and crime analysis</li> <li>Safety, risk, and crime management framework</li> <li>Safety designers, architects, and analysts to balance safety controls against risks at scale</li> </ul>
Social capital	<ul> <li>The price and value generated through the human associations or systems that allow a society to function efficiently</li> <li>Origins in classical and old philosophical concepts of the upright society and the role of citizens in encouraging social wellbeing</li> <li>Societies with low social capital show more adverse results comprising higher crime rates</li> <li>Social capital as the networks, norms and trust that permit a society to function effectively</li> </ul>	<ul> <li>Community policing</li> <li>Reassuring policing</li> <li>Integrated safety, security, and crime framework</li> </ul>
Residents' perception of safety	<ul> <li>Tendency to assume that rises in, or high levels of, crime and disorder will automatically result in worsening neighborhoods' safety</li> <li>Controls considered adequate in the past tend to be insecure today and in future as advances in the knowledge and capabilities of attackers evolve</li> <li>People who live in gated communities control access through key cards, electronic codes, video surveillance equipment, and security guards, measures that deter crime and keep strangers including unwelcome visitor out, making the community quiet and safe but not fully immune from crime and safety imperfections</li> </ul>	<ul> <li>Gated and walled neighborhoods and enclosures</li> <li>Spatial gentrification</li> <li>Spatial fragmentation and splintering</li> <li>Spatial safety, security, and crime infrastructure hardening and targeting</li> </ul>
Safety	<ul> <li>Safety is an ambiguous and ambivalence concept that assumes different meaning in time, space, and context</li> <li>In well-resourced communities, safety incorporates security in terms of ability to protect against known risks, as well as the application of technology and manpower against criminal intent</li> <li>Managing a growing sense of unsafe neighborhood and environments is among the most pressing concerns for public policy</li> <li>Building a safer society strengthens and enhances resilient communities' development</li> <li>Interpretation, negotiation, and definition of a sense of safety and security is a reflexive process in which individuals and communities integrate and link both objective and subjective dimensions of safety and security</li> </ul>	<ul> <li>Safety, security, and crime orientated and sensitive development plans, improvement plans and schemes, and SDFs (Spatial development frameworks)</li> <li>Building safe environments, streets, public spaces, and neighborhoods</li> <li>Resilient communities</li> </ul>
Gated communities	<ul> <li>A gated community is a residential development with controlled access by means of a security gate located at the front entrance</li> <li>Sometimes the entire neighborhood is enclosed within a perimeter of gates</li> <li>Physical measures, in combination with hired guards, replace the older social control mechanisms, which are based on community social cohesion</li> <li>Gated communities refer to a physical area that is fenced or walled off from its surroundings, either prohibiting or controlling access to these areas using gates or booms</li> <li>Enclosed neighborhoods refer to existing neighborhoods that have controlled access through gates or booms across existing roads. Many are fenced or walled off as well, with a limited number of controlled entrances/exits and security guards at these points in some cases</li> </ul>	<ul> <li>Urban acupuncture</li> <li>Spatial fragmentation, segregation, exclusion, and inclusivity</li> <li>Inclusive cities</li> <li>Just cities</li> <li>Resilient cities</li> </ul>

### TABLE 3 Schematic literature review of representation of safety, security, and crime theoretical groundings.

(Continued)

### TABLE 3 (Continued)

Concept and notion	Purpose	Implications for policy, planning, and design
Territorial geographies theory	<ul> <li>If spatial boundaries and order are threatened, socio-spatial control responses are the outcome</li> <li>Forms of socio-spatial control take place in terms of what Foucault identifies as discourses and practices of governmentality and territoriality</li> <li>Governmentality, or "the conduct of conduct," marks people and places by regulating through technologies of discipline who should be in public space and what is defined as public space</li> <li>Emerging practices define and redefine what and who should be included within the public and what and who should not</li> <li>Territoriality, a variation of spatial policing and targeting, is another method of socio-spatial control used to delineate public space and limit access to public space for those who are not considered citizens</li> </ul>	<ul> <li>Functional spatial planning</li> <li>Spatial targeting</li> <li>Spatial integration</li> <li>Spatial fragmentation</li> <li>Spatial splintering</li> <li>Foucauldian planning theory and philosophy</li> <li>Spatial and territorial governance</li> <li>Communicative and collaborative planning</li> </ul>
Community policing theory	<ul> <li>Policing of space occurs at various scales through various means, ranging from the policing by law-enforcement agencies to community watch groups</li> <li>Neighborhood watch groups—given their own systems of vigilance (in cooperation with local law enforcement), are able to police spaces through alternative means of policing (for example, members of a group can physically patrol certain crime 'hot spots' for much longer than can a police officer or patrol team)</li> <li>Neighborhood organizations that can take the form of block watch groups, neighborhood associations, homeowners' associations, and crime prevention councils are often involved in forms of community policing</li> <li>In these neighborhood associations, there exists a community of fear based on the threat of an "invasion by outsiders"</li> <li>Residents believe their neighborhoods are under siege by outsiders, and they seek to "take back" their community</li> <li>Community policing is often not representative of the larger community as residents with greater social resources and instances in which this leads to policies which "target members of the community who do not [or even cannot] participate" have been recorded and witnessed in practice</li> </ul>	<ul> <li>Participatory and integrated policing</li> <li>Local level crime, safety, and security planning</li> <li>Street level crime, safety, and security planning</li> <li>Block level crime, safety, and security planning</li> <li>Community Ubuntu ethics of care, responsibility, humanity, and sympathy</li> </ul>
Broken windows theory	<ul> <li>The basic premise of broken windows theory is that if a window gets broken and is not repaired, it is assumed, both by the community and by the outsider, that the building is not cared about by its inhabitants or the neighborhood</li> <li>Neighborhood morale begins to decline and criminals move in</li> <li>The chain effect is more broken windows and an escalation of nuisance crimes, such as graffiti, vandalism, and trespassing</li> <li>Broken windows theory is applied by police and community policing organizations through arresting and reporting of petty crimes such as graffiti, vandalism, and trespassing</li> <li>The focus is on dissipating crime before it spirals out of police and community control</li> <li>Broken windows theory is a way of controlling social meaning and, by doing that, changing human behavior</li> <li>Broken windows theory is not just about windows, but the control of disorderly people. Broken windows can be made of glass, but they can also be people</li> </ul>	<ul> <li>Governmentality and territorial planning</li> <li>Spatial policing and targeting</li> <li>Abandoned houses, structures, and buildings</li> <li>Vacant land, stands, and (re)development</li> </ul>
Geographies of exclusion	<ul> <li>Johnston (2001, p. 540) defines a neighborhood as an area "within which there is an identifiable subculture to which the majority of its residents conform."</li> <li>A process of including neighbors and excluding those not constructed as such and reinforcing conforming behavior</li> <li>Exclusion may take the form of social sanctions, in which strangers or those seen as outsiders or undesirables are ignored or harassed</li> <li>Harassment can be from residents, community watch groups, or the police or mob justice</li> </ul>	• Crime prevention through environmental design (CPTED)

(Continued)

#### TABLE 3 (Continued)

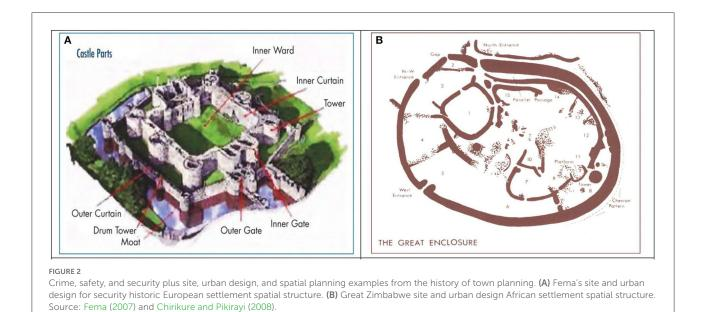
Concept and notion	Purpose	Implications for policy, planning, and design
Crime prevention through environmental design (CPTED)	<ul> <li>CPTED is the design and use of the built environment in a way which leads to a reduction in both the fear and incidence of crime and an "improvement of the quality of life."</li> <li>The basics of CPTED: natural surveillance, access control, definition of territory, image and maintenance, and community activation</li> <li>Making environments easy to see into/out of so that users of that space can see what is happening in or on all parts of their property</li> <li>Making the environment unfriendly for trespassers and potential criminals so that they feel unsafe because they are too visible</li> <li>Lighting is an important part of natural surveillance, but the precise type of lighting is key</li> <li>Glaring or direct lights can be "dangerous and hide criminal activities."</li> <li>Access control is about "determining who you want on the property and limiting access to those you do not want."</li> <li>It is about designing and placing walkways, building entrances, fences, landscaping, and lighting in such a way as to discourage crime</li> <li>Territorial definition is about promoting the "proper use" of zones, i.e., four zones (public, semi-public, semiprivate, and private)</li> <li>Use of signage, e.g., "No Trespassing/No Loitering" or "No Parking" signs can deter crime</li> <li>Image and maintenance—If one keeps properties looking good on all sides, it "sends a powerful message that the people here care about this place and will not tolerate bad behavior in this area."</li> </ul>	<ul> <li>Crime prevention through environmental design (CPTED)</li> <li>Safe walking routes</li> <li>Walking buses</li> </ul>

Sources: Authors own construction and adapted from Kelling and Wilson (1982), Rose (1993), Sadd and Grinc (1994), Putnam (2000), Johnston et al. (2001), MacAllister et al. (2001), Flyvbjerg et al. (2002), Minnery and Lim (2005), Elden (2007), England (2008), Malette (2009), Morgan (2013), Makinde (2014, 2020), Wilson and Kelling (2015), Muiga and Rukwaro (2016), Olajide and Lizam (2016), Musyoka et al. (2017), Jiang et al. (2018), Mashhadi Moghadam and Rafieian (2019), Sarhan (2020), and Security (2021).

location" or "a group of people with a common characteristic or interest living together within a larger society" (Dunn, 1996; Clough, 1999; Jordan, 2018). Invariably, the concept of the community can have interpretations in terms of an extended and expanded concept and notion of the house/home and neighborhood that creates a sense of belonging, cohesion, bonding, togetherness, and unity of common purpose within the bounds of diversity and differences in a township, suburb, or city-wide environment.

Considering the proceeding debates, the history of urban planning and spatial design has numerous studies that clearly incorporate fear (of crime, safety, and security plus). For example, the classical design of castles and walled cities (found in both pre-colonial and post-colonies of developed and developing countries), in terms of the courtyard design and the Cul-De-Sac and Radburn principle, has long demonstrated the influence of location, site design, urban design, spatial planning, landscape architecture, and public planning in creating safe environments, neighborhoods, and homes (refer to Figure 2). The medieval cities and castles, Bentham's (1830, 1843a,b) classic "panoptican" prison design, Baron Haussman's Parisian boulevardization, and Jacobs's (1961) reliance on natural surveillance ("eyes on the street") to reduce fears of crime, safety, and security related focused on research studies that illuminate the interaction, integration, and complementarity between private, citizen, and state-driven fear spatial design, planning, and management strategies (Lemanski, 2006; Li et al., 2011; Frimpong, 2016; Philo et al., 2017; Courtney, 2018).

Urban planning and design principles, norms, and standards to counter crime, safety, and fear plus issues consider the following elements summarized in the CPTED (refer to Figure 1): built and neighborhood environments that are easy to see into/out; lighting to make criminals and intruders impossible to hide; designing and placing walkways; building entrances and fences; landscaping; and lighting in such a way so as to discourage crime are important hallmarks in home, site, street, neighborhood, and town/cityscapes design and spatial logic systems (Cozens et al., 2005; England, 2008; Owusu et al., 2015; Iqbal and Ceccato, 2016; Lee et al., 2016; Marzbali et al., 2016; Sohn, 2016; Thani et al., 2016; Mihinjac and Saville, 2019). Thus, connecting, linking, and integrating security, urban design, and spatial planning in a harmonious way are central to creating safe and friendly home/houses precincts, urban streetscapes, blockscapes, neighborhoods, suburbs, and cities that are a pleasure to work, live, and recreate in. These building blocks are linked to each other in an "onion" security, urban design, and spatial planning framework in which each unit of analysis builds and adds a layer and skin of (in)security, urban design, and spatial form that, in aggregate, constitute the "total" security, urban design, and spatial planning safe and friendly environment. This security "system of systems" "onion-layering" security, urban design, and spatial planning system create a value chain that if "broken" or disturbed, has reverberating impacts on the need for system security, urban design, and spatial planning framework adjustment and amendments in attempts to recover and imprint security, urban design, and spatial planning norms and standards of safe and secure environments subscribed in



each area. Considering the discussion, the importance of fullcycle analysis and activation of these linkages in application to

urban or rural setting cannot, therefore, be over-emphasized.

the crime, urban design, and spatial planning context of any

# 4. Discussion of results and findings

This section discusses study results and findings from the key informants' interviews (KII) as well as an analysis of crime statistics extracted from the relevant databanks. In addition, the study recommendations, study limitations, and areas for future research are also explored.

# 4.1. Key informants respondents: Descriptive statistics

Forty-four (44) key informants were purposively sampled by the researcher for their knowledge of the crime, safety, and security in Louis Trichardt and the new town residential suburb. Table 4 presents the demographic breakdown and representativeness of the study respondents.

The selected key informants had first-hand information working with the district development planning forum, spatial planning and human settlement and environmental design, IDP Representative Forum, IDP Clusters, IDP Steering Committee, Community Policing Forum, Crime Intelligence, and Investigating Crime (refer to Table 4). They thus provided critical insights, reflexive thinking, and perceptions with respect to the integration and intersection of crime, safety, and security with environmental design, architecture, street planning layout,

spatial planning, community policing, statutory constitutional peace, and order as well as general environmental wellbeing of streetscapes and neighborhoodscapes. These insights assisted in deepening and expanding the interpretation of the discourse under investigation. It is suffice to point out that the IDPs in the study area have prioritized basic service delivery provision with an emphasis on water and energy and implied attention to crime, safety, and security. The identified gap partly explains the lack and absence of architectural Liaison Officers in the police departments and local authorities for structured engagement and resolution of crime, safety, and security matters in the study area. Although preventing and combating crime is not easy, it is, however, not an insurmountable task. With greater cooperation between the state and non-state actors, the various types and categories of crime can be tackled head-on. However, attention must not be lost that those solutions to (re)solve these issues are complicated and rely on a level of state resources/competence that seems difficult to materialize if we use prior knowledge and experience on how similar problems have played out in practice. This perhaps calls for the need for both the state and non-state sectors to re-invent and innovate differently in seeking to transform the crime, safety, and security landscapes in blockscapes, streetscapes, and neighborhoodscapes in any setting.

# 4.2. Crime statistics trends in the study area

Data sets from SAPS statistics and the ISS were accessed and filtered by sub-district and precinct to reflect the data relevant

#### TABLE 4 Key informant respondents.

Knowledge and expertise domain representation	Selected expertise profile	Number of purposively selected respondents or participants	Age (years) (mean)	Ger	nder	Number of years living in Louis Trichardt or Louis Trichardt new town	Percentage of total research participants
				Female	Male	(mean)	
District development Planning forum <sup>a</sup>	<ul><li>Spatial planners</li><li>LED Officers</li><li>University of Venda Lecturers</li></ul>	9	41.6	5	4	18.5	20.45
IDP representative forum <sup>b</sup>	<ul> <li>Activist/lobby group representing aged people's forum</li> <li>Moral regeneration and youth council</li> <li>Local Service Delivery and Municipal Resident Engagement Forum</li> </ul>	10	44.8	6	4	24.2	22.72
IDP clusters <sup>c</sup>	<ul> <li>Representative from COGHSTA (planning and development)</li> <li>COGTA (planning and development)</li> <li>Provincial Treasury Representative (IDP)</li> </ul>	6	33.5	2	4	4.2	13.60
IDP steering committee <sup>d</sup>	<ul> <li>Senior Manager—Municipal Manager</li> <li>Senior Manager—Development and Planning</li> <li>Senior Manager—Director Community Services</li> </ul>	5	35.3	3	2	7.2	11.36
Community police forum <sup>e</sup>	<ul><li>Crime intelligence</li><li>Investigating crime</li><li>Stakeholder relations</li></ul>	6	45.2	4	2	12.9	13.60
Development and real estate industry	<ul><li>Realty 1</li><li>Harcourt limitless</li><li>Anhetico properties</li></ul>	8	50.1	5	3	20.6	18.18
		44		25 (56%)	19 (44%)		100

<sup>a</sup>This Forum is Chaired by Development & Planning General Manager and composed of the following: the district and its four local municipalities, Development and Planning Managers, Technical Managers, Local Economic Development (LED) Managers, Integrated Development Plan (IDP) Managers, Spatial Planners, Surveyors, Transport Planning Managers, Geographic Information Systems (GIS) Managers from municipalities, University of Venda, Madzivhandila Agricultural College, Parastatals, i.e., state-owned enterprise, Representatives from sector departments at planning sections, and representatives from Traditional Leaders.

<sup>b</sup>This is Chaired by the Executive Mayor and composed by the following stakeholder's formations—inter alia: Vhembe District Municipality, Local Municipalities i.e., Makhado, Musina, Thulamela, and Collins Chabane LM, Governmental Departments (District, Provincial, and National Sphere representatives), Traditional leaders, Organized business, Women's organization, Men's organization, Youth movements, People with disability, Advocacy Agents of unorganized groups, Parastatals, Non-Governmental Organization (NGO), Community-Based Organization (CBO), Other service providers, i.e., consultants and constructors, Other Social Sectors and Strata, University of Venda, Madzivhandila Agricultural College, Technical and Vocational Education and Training (TVET) colleges, Aged People's Forum, Moral Regeneration and Youth Council.

<sup>c</sup>Chaired by departmental General Managers and composed of experts, officials, and professionals from all spheres of government: Governance and Administration, Economic, Social, Infrastructure, and Justice Clusters.

<sup>d</sup> Chaired by the Municipal Manager and composed as follows: General Managers, Senior Managers, Managers, Projects Managers, Technicians (post level 4 and 5), Professionals (post level 4 and 5), Specialists/ Experts (post level 4 and 5), and Project Management Unit (PMU).

<sup>e</sup> South African Planning Services Act (SAPS) Act 68 of 1995 legislated that Community Police Forums (CPF) as the only recognized consultative forum designed to permit communities to make their policing concerns known to the police. Community Policing Forum is a platform where community members, organizations (CBO, NGO, Business, Faith-Based Organizations (FBOs), youth organizations, women organizations, School Governing Body (SGB), other relevant stakeholders (provincial government, local government, traditional authority, and parastatals), and the police meet to discuss local crime prevention initiatives.

to Makhado Local Municipality. Property crime and propertyrelated crime instances are very high in the study area (refer to Table 1). While this is the case, attention should not be lost on the other crimes as criminals usually commit the crimes in a chain and a multi-pronged comprehensive and all-inclusive approach to tackling crime and safety matters are important. An approach that isolates and targets one crime and safety hotspot and thematic zone area will result in displaced crime and safety spill-over effects. Crime has been on an upward trend from 2006 to 2020 (refer to Table 1). At the same time, due to the COVID-19 lockdown in 2021 together with stronger local neighborhood activity during this period, the crime levels were low. This upward and concerning trend in crime activity was lamented by one of the key activist informants as follows:

"When I moved to stay in Louis Trichardt town in the early 2000s, this was owing to a job opportunity I was very keen to pursue. The little town was sweet, clean, and peaceful. I am afraid I cannot say the same about the town as of now. I remember I could hang clothes until very late in the night and would sometimes forget to pick up the clothes on the line. However, my family and I would wake up and still find the clothes on the line-intact. Now mention this to fellow residents and it is like you are talking folk stories or jokes. We now must be vigilant. We now have an active neighborhood watch group that also has an interest in the development of the town. They are night patrol teams that work hand in hand with the police. These patrol the streets at night for seven days. Different teams do this every day, and they have nicknames and identity codes that I will not share with you. They are doing a very good job and assisting with identifying bushes that should be cleared, overgrown grass that should be cut, and identifying abandoned or vacant stands to establish owners and ensure that these areas are not nests for unscrupulous elements. They have a functional system which we are grateful for. I know they are working on hiring a security company for the neighborhood and have engaged well with the municipality to implement a city-wide CCTV programme to assist in crime detection and prevention." Extract of a verbatim interview with a key informant respondent local development activist in the study area.

As reflected in Table 1, with regard to the burglary at residential premises in the police precinct, Makhado is a crime area of concern. Burglary has been an increasing trend, creating fear, security, and crime plus challenges for the residents. Usually, the spike tends to be in the early year (i.e., January to March) and midyear around (i.e., August and September) as well as October and November. These are linked to the holiday and festive seasons as well as the beginning of the year in which some key informants attributed anecdotal evidence to returning "illegal immigrants" from the north of South Africa. Although this perception was shared, there were no hard statistics to support and confirm this viewpoint. Regarding the current levels of crime in Makhado Local Municipality, in 2022, residential burglary and general theft are the highest forms of crime common in the study area. This places in perspective on residents' crime, safety, and security fear plus concerns, thus prompting residents to respond in various ways such as changing traveling behavior and patterns and upgrading home security systems, such as buying dogs and cats for added security. Property- and contact-related crimes are high in the study area. This is because property attacks usually involve contact with thieves.

# 4.3. Barriers to secure streetscapes and neighborhoodscapes

The barriers identified from the literature and confirmed by key informant stakeholders of the new town Louis Trichardt neighborhoods' settlements were ranked according to their RII (refer to Table 5).

The ranking that crime, safety, and security plus matters are indeed social and economic issues corroborates previous findings of similar and related studies that apply the "broken windows" theory to the phenomenon (refer to Table 5) (Frimpong, 2016; Wrigley-Asante, 2016; Beck, 2019; Oh et al., 2019). The major crime, safety, and security streetscapes and neighborhoodscapes barriers to safe neighborhoods' settlements and built environment areas are as follows: spatial geographical socio-economic differentials and wealth inequalities (RII = 0.89), lack of visible and quick reaction of police crime unit (RII = 0.78), high rates of unemployment (especially among the youths and active working groups) (RII = 0.73), and inadequate stand and home architectural design and safety design and friendly set-up (RII = 0.62). However, the presence of illegal immigrants (RII = 0.52) and inadequate environmental and urban planning design neighborhoods and streets (RII = 0.40) are low ranking factors that explain the architecture and dimensions of crime, safety, and security streetscapes and neighborhoodscapes in the study area. The need to address the spatial and economic geography inequalities, inefficiencies, and settlement distortions have long been identified as a stubborn legacy that requires resolution in South Africa (Nightingale, 2012; Turok, 2013; Chakwizira et al., 2018a). The 2030 National Development Plan (NDP) in South Africa highlights the importance of creating a reassuring and world-class police and security system in South Africa. Chapter 12 on building safer communities objective is: "In 2030 people living in South Africa feel safe and have no fear of crime. They feel safe at home, at school, and work, and they enjoy an active community life free of fear. Women can walk freely in the street and the children can play safely outside. The police service is a well-resourced professional institution staffed by highly skilled officers who value their work, serve the community, safeguard

Barriers to safe neighborhoods' settlements and built environment	Weigh	ting (x)/	response	Weighting (x)/response frequency (f)	ıcy (f)	Σf	IX	R	RII rating interpretation	Rank
	7	2	м	4	S					
Spatial geographic socio-economic differentials and wealth inequalities	2	1	3	7	31	44	4.45	0.89	Very high	lst
Lack of visible and quick reaction police crime unit	3	4	8	8	21	44	3.90	0.78	High	2nd
High rates of unemployment (especially among the youths and active working groups)	я	2	Ŋ	11	19	44	3.65	0.73	High	3rd
Inadequate stand and home architectural design and safety design and friendly set-up	~	3	œ	10	12	44	3.11	0.62	High	4th
Presence of illegal immigrants	10	6	8	10	8	44	2.63	0.52	Low	5th
Inadequate environmental and urban planning design neighborhoods and streets	18	10	2	4	9	44	2.04	0.40	Low	6th
$1 = \text{strongly disagree}$ , $3 = \text{neutral}$ , $4 = \text{agree}$ and $5 = \text{strongly agree}$ , $\overline{x} = \text{mean}$ , $f = \text{frequency}$ . Intermetation of the RU values is as follows: if RU < 0.60, the item is considered to have low rating: if 0.60 < RU < 0.80, the item is considered to have very high rating.	i, f = frequency rating: if 0.60	∕. < RII <0.80,	the item is co	onsidered to h	ave high ratin	g: if RII > 0.8	30, the item is	considered to	o have verv high rating.	

lives and property without discrimination, protect the peaceful against violence, and respect the rights of all to equality and justice." The requirement for better policing presence, availability, accessibility, and velocity in addressing crime, safety, and security is a requirement and expectation that transcends nation-states throughout the world (Millie and Herrington, 2005; Millie, 2010, 2014; Ratcliffe et al., 2015). The matter of the inadequate site, home and neighborhood environmental, spatial planning, and design deficiencies is a matter at the core of urban design and planning (Cozens et al., 2005; Owusu et al., 2015; Iqbal and Ceccato, 2016; Lee et al., 2016; Marzbali et al., 2016; Sohn, 2016; Thani et al., 2016; Mihinjac and Saville, 2019; Saraiva et al., 2021). The following transcript extract from a resident who owns a Security and Alarms Company provides useful insights on potential security features that one can consider in building home defense and seeking to make houses and homes safer:

"Look, residents and everyone must understand that criminals are out there on the prowl and looking for the slightest opportunity to break into your home, company premises, car etc., and take valuables and property. What I would advise and generally advise clients, relatives, families, and friends is that have clear entrances and transparent walls or elevation that allow your home/house or premise to be visible from the main street. Have lighting and if possible, security sensor lights that are triggered by movements. Also having beams and a security system linked to a security company provides a sense of added safety and security. Increasing the layers that intruders must peel through, from the wall, razor wire or electric fencing, or spikes, strong locks and doors, extra door screens, and good burglary to ensure you delay any forced attempts and give you reaction time is important. Having a dog or dogs can also deter criminals and even cats can assist in case of intruders. If you have an alarm system always test that it is working. It also helps to have contact numbers of your neighbors, the police hotline as well as being on the social/community neighborhood watch group platforms. In the event of an attack, you can always alert these systems of networks so that they can be activated for support. In general, also, remember to be vigilant as usually criminals study and comb your area for some time studying all the victim's movement patterns, activities as well as profiling the victim household in terms of composition by age, sex, and other information etc." Extract of a verbatim interview with a key informant respondent who owns a security and alarm company operating in the study area.

Figure 3 presents streetscapes pictures of different streets in the new town, Louis Trichardt. On the other hand, Figure 4 presents buildingscapes skyline and architectural changes over time in the study area.

Different households and residents have erected different types of security systems (Figure 3). These range from low transparent walls and open fencing for increased inside and outside surveillance, to high closed off walls

TABLE 5 Barriers to safe neighborhoods' settlements and built environment areas in Louis Trichardt town.



Pictures of streetscapes in the new town, Louis Trichardt. (A) Mimosa street: low and open fencing/walling. (B) Rietbok street: no fencing, high and closed durawalls/fencing. (C) Leeu street: no fencing—landscaping, gardening, and elevation. (D) Bauhinia street: high strong walls, electric fence, and gate.

in which both inside and outside surveillance are blocked and extremely curtailed usually accompanied by electric fences, CCTV camera, and armed response security teams' subscription and protection. The main private armed response security companies operating in Louis Trichardt and the study area are Big 5 Security Company, DRS Security Company, and TMS Security Company among others. Similarly, at the same time, buildingscapes skylines have evolved over time with a mixture of open and closed building systems being constructed and developed in the study area (Figure 4). The issues of securityscapes, neighborhoodscapes, streetscapes, blockscapes, and mapping riskscapes are matters that have also been investigated and identified as critical in seeking to understand barriers in advancing safe communities and neighborhoods. Indeed, barriers to crime, safety, and security are complex, multiple, interconnected, and interdependent, suggesting that solutions to overcoming these barriers need collaborative engagement and partnership of all role players and actors involved in safety, security, crime prevention, combating, and reduction value chain.

# 4.4. Advancing secure streetscapes and neighborhoodscapes in Louis Trichardt town

Potential steering mechanism and inflection points to advance crime safe and security streetscapes, blockscapes, and neighborhoodscapes environments were identified from the literature and confirmed by key informant stakeholders of the new town Louis Trichardt neighborhoods' settlements and, thus, were ranked according to their RII (refer to Table 6).

Entrepreneurship, economic growth, innovation, and diversification strategy (RII = 0.87) are at the core of measures and actions meant to advance safe neighborhoods' settlements and built environment areas in Louis Trichardt town specifically, but South Africa generally and developing countries in general (refer to Table 6). An economic approach to solving socio-economic problems manifesting in crime, safety, and security plus challenges is not a new approach but a well-established approach (Judd, 2004; Scheider et al., 2012; Soltes et al., 2020). The challenge was to build strong local integrated and balanced economic systems and structures that can foster an environment



Buildingscapes skyline and architectural changes over time in Louis Trichardt. (A) Modern house with high wall, electric fence, and transparent electric gate. (B) Old style (1970–1980s) house with tree and steel open fencing and gardening. (C) Gated community housing estate with open communal courtyard. (D) Modern double storey building—open and closed landscaping and elevation security designs at play.

that encourages job creation and employment opportunities (RII = 0.83) at rates higher than the demand for jobs and employment. The following transcript extract from a key informant who is an urban design and planning expert provides useful insights on how the spatial and mobility turn pathway can be used as a pathway in fostering the existence of safer environments and communities:

"The legacy of the spatial divide and fragmentation in South African cities must be addressed with a greater sense of urgency and velocity than we have witnessed before. The longer we nurse this wound, the longer it will continue to pain and hurt us in so many ways. The situation in which the country remains one of the most unequal societies in the World, with the gini-coefficient hovering around 63 does not do good to various well-meaning efforts by government to tackle poverty, unemployment, and inequality. Given this context, areas of high income are seen as spatial enclaves of wealth and opportunity by criminals who predominantly come from the low-income areas and poverty enclaves, or persons sometimes being labeled as illegal migrants, although crime knows no border, nationality, or race. Urban designers, architects, planners, and various actors involved in the planning, renewal, upgrading and establishment of human settlements should always plan and design the blocks, streets, and neighborhoods with a view for implanting in-built design policing and social surveillance systems in place. Retrofitting designs after plan approval and implementation always places the bigger burden for financial capital investment for upgrades on the residents and to some extent the municipality. In short, many gains in friendly, safer designs and communities can be achieved with participatory urban design planning and the inclusion of multiple disciplines and stakeholders interested in neighborhood, town, and urban planning and development."

tow
dt t
lar
rich
uis Tı
Loui
in L
eas
nt ar
mer
onr
1
t env
buil
nd b
a
ments
leme
E
s' set
oods
rho
oqu
sigh
e ne
saf
lce
van
adv
ts to
oint
ŏ.
tion
lect
inf
and
ism
anis
SC
Ξ
ring
teer
al si
intial
ote
6 P.
3LE 6
~~~

Potential steering mechanism and inflection points to advance safe neighborhoods' settlements and built environment areas	Weig	hting (x)	Weighting (x)/response frequency (f)	e freque	ncy (f)	$\Sigma f$		RII	RII rating interpretation	Rank
	н	2	м	4	ß					
Stimulating jobs creation and entrepreneurship opportunities	1	2	4	8	29	44	4.36	0.87	Very high	1 <sup>st</sup>
Integrated community and police enforcement and compliance management systems and procedures	4	7	4	5	32	44	4.27	0.85	Very high	2 <sup>nd</sup>
Developing a spatially balanced and integrated urban mixed economy and settlements	5	Ŋ	б	ø	26	44	4.15	0.83	Very high	3rd
Retrofitting and implementing environmental and urban planning design neighborhoods and streets "crime, safety, and security" hotspots improvement plans and strategies	~	m	6	~	18	44	3.59	0.71	High	4 <sup>th</sup>
Capacity building, training and awareness on safety, crime, and security innovation and advancements for both community and police department	10	9	n	6	16	44	3.34	0.66	High	5 <sup>th</sup>
Addressing border immigration imperfections and irregularities	16	5	8	3	12	44	2.77	0.55	Low	6 <sup>th</sup>

TABL

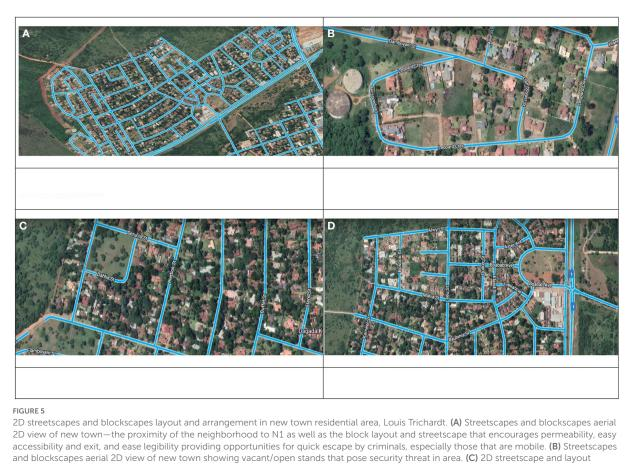
*Extract of a verbatim interview with a key informant respondent who is an urban design and planning expert in the study area.* 

Figure 5 presents 2D mapping illustrations of streetscapes and blockscapes layout and arrangement in the new town residential area, Louis Trichardt.

The 2D mapping of streetscapes and blockscapes in new town residential area shows that different forms of planning and design principles were used in the layout and arrangement of the neighborhood (Figure 5). These spatial planning and urban design models are predicated on the need to encourage accessibility, legibility, and permeability, bringing variation in street function, length, size, and distribution with diverse crime and security implications. In trying to maximize place-making connectivity and linkages of neighborhoods, the challenge lies in seeking to balance these principles with the need for safety, security, peace, orderliness, serenity, and the protection of the neighborhood quality of area.

While it can be argued that the ideal would be to design homes and neighborhoods that are crime-related, the reality is criminals are always re-inventing themselves in pursuit of their evil intentions. Interestingly, the findings from the study are consistent with wider literature that highlights the importance of integrated community and police enforcement and compliance management systems and procedures (RII = 0.71). The need for innovation and advancement in police systems (i.e., including harnessing the power of the Fourth Industrial Revolution and its attendant technologies) complementary to integrated community policing systems has been suggested as one way of fighting crime, safety, and security plus issues better and requires further improvement and enhancement continuously (Sadd and Grinc, 1994; Matlala, 2018; Karreth, 2019; Laufs and Borrion, 2021). Overall, finding lasting solutions cannot be complete without also exploring further the role that appropriate safe home designs and streets at the local and site levels in terms of organization and orientation to encourage safer environments are in place (RII = 0.71). Hence, the need for capacity building and literacy programmes on CPTED (RII = 0.66) for both police security and residents remains key (Cozens et al., 2005, 2019; Cozens, 2015; Fennelly and Perry, 2018; Al-Ghiyadh and Al-Khalifaji, 2021). These initiatives could take the form of ensuring that municipalities conscript the Architecture Liaison Officers in the police station and local authorities, whose role would be to assist with advise and liaison on the streetscapes, blockscapes, and neighborhoodscapes safety from an architectural, urban design, and spatial planning perspective. In addition, to provide assessments, suggestions, and guidance for layout and structural design upgrades after crime breaches, they would also conduct pro-active services with respect to assisting in the creation of safe streetscapes, blockscapes, and neighborhoodscapes from a technical service. Competitions and rewards [covering provinces; districts; local municipalities; nongovernmental organizations (NGOs); community organizations and groups; primary, secondary, and high schools; Technical

۲n.



showing big open space as well as stands bordering farms—which edge farmlands and forests are used by criminals as get-away and hiding nests. (**D**) 2D streetscape and blockscape showing cul-de-sac and short avenues that enhance neighborhood surveillance and community or street/block policing.

Vocational Education and Training (TVET), Universities] linked to police label secure housing, confronting xenophobia, violence, and crime with schemes and steering mechanisms that can be linked to home insurance schemes and discounts could be part of an extended home safety and design value chain system. Invariably, home areas with secure police labels or secure by design certification will have in theory higher values, provide a better perceived return on investment, and create a sense of better security and safety systems for the residents. This training can be scaled up to include international training and certification of police officers in CPTED, which currently is not the case in the study area. The South African Council of Planners (SAPLAN) and South African Council for the Architectural Profession (SACAP) could be enlisted by local governments through the South African Local Government Association (SALGA) to assist with pioneering work for the development and piloting of customized crime, safety, and secure house and spatial planning designs, using international benchmarks and practice as a departure point (Stummvoll, 2012; Chiodi, 2016; Kent and Wheeler, 2016; Saraiva et al., 2021). The capacity building and training workshops, covering all

and and the safety in streetscapes

conquering societies.

# safety in streetscapes and neighborhoodscapes

The matter of xenophobic violence, crime, and safety in South African streetscapes and neighborhoodscapes has been a recurring wave since 2008 (Moyo and Nshimbi, 2020). The lived realities of South Africa project a narrative in which the need to explore how alternative and expanded options and solutions including spatial, urban, block, and building layout designs can be incorporated as technical solutions to resolving the problem. It was argued by one participant that "a smart involvement of the taxi industry in addressing the xenophobia challenge would be a masterstroke." This was viewed in terms of the taxi

geographic scales, sectors of the economy, all inclusive (gender,

age, disability) will be essential in making in-grounds to the

emergence of positive post-colonial urban resilient and conflict

industry's ability to manage and being involved in the interface of transporting commuters from residential areas to work and recreational facilities. It was argued that they can form a human shield in fighting xenophobia and even looting shopping malls as they have a stake and are an important component of the value chain of the business and commercial industry as an enterprise. If both the shops and the passengers upon whom their derived transport business is based are negatively affected, then their livelihood and existence are seriously threatened. On the other hand, addressing border immigration imperfections and irregularities (RII = 0.55) was the lowest ranked issue by the respondents as a key driver in seeking to (re)solve streetscapes crime, safety, and security matters in the study area. This finding was unexpected as it ran counter to the mainstream theorization and construct of xenophobia, operation dudula, crime, and security that dominate mainstream mediascapes and literature (Lamb, 2019; Moyo and Nshimbi, 2020). The construct labels and creates an image of clubbing foreign migrant labor and illegal migrant labor together and conceptualizes a foreigners' typology narrative as fueling instability and anger from the public and communities in which they live as they are viewed as stealing jobs and economic opportunities from the localscreating subtle and visible forms of inter-personal and collective violence that in maturity take the form of xenophobia violence (Lamb, 2019). In probing the participants, they all acknowledged that the presence of (il)legal migrants who were sometimes referred to as foreigners was an expression of the "fear of otherness" in communities (Lemanski, 2006). It was argued by some of the study participants that while it is easy to blame foreigners for crime and violence, the truth on the ground is that "crime knew no nationality, tribe, race, or color" as it was being committed by persons from any background, racial or national descend. Several participants highlighted that they were "aware of a number of incidences in which foreigners or suspected foreigners without any skill or permit (who are, therefore, by an extension (il)legal and undocumented laborers or persons in the country) were involved in crime such as stealing, pickpocketing, and housebreaking." However, the same participants were much more concerned that these (il)legal migrants and foreigners were vulnerable, cheap laborers, easy prey and pawns exploited through being "under-paid, under-employed" and, therefore, a willing instrument in the capitalism model of economic development as well as being instruments used in committing the crime, taking instructions from well-established syndicates, who were not "foreigners or illegal immigrants in most cases" to begin with. Some participants further argued that to tackle the issue of xenophobia, crime, and security, focusing on illegal migrant laborers or persons was an incomplete approach and perhaps by and large missing the real socio-economic inequality issues that needed priority and redress. This corroborates similar findings on the mechanism to solve xenophobia requiring integrated and comprehensive solutions covering the gamut of social justice, social cohesion, innovations on foreigner-citizen working models of contact, internalized racism discourses,

socio-economic poverty and inequality, strengthening training and compliance on immigration and refugee laws, nationalism and post-urban colonies development dilemmas, township and informal settlement dynamics, governance, and politics (Ejoke and Ani, 2017; Kerr et al., 2019; Ngcamu and Mantzaris, 2021). It was in the opinion of one of the participants "focusing on the symptoms of the problem, instead of focusing on the root and trunk causes of the problem." These findings corroborate prior findings on vigilantism, violent protests, and xenophobia in South Africa, especially from poor communities in South Africa, in which it has been argued that the violence may have been orchestrated by perverted constructs of social cohesion galvanized and trumpeted on the genuine socio-economic inequalities and service delivery inadequacies in communities (Kerr et al., 2019; Lamb, 2019). A possible explanation to the findings and drift in understanding and exploring the views of the participants in the study area being different from perceived mainstream literature discourses on xenophobia in South Africa can be explained from many folds: (1) the case study area, new town residential area, is a high-income and affluent area; (2) Louis Trichardt town is home to a healthy mixture of both highly skilled and expert professionals who mix with ordinary community members in various socio-economic activities presenting multiple opportunities for engagement, communication, and integration; (3) the region displays very strong inter-generational socio-economic historical lineage, inter-marriages, and cultural background ties shared between the former pre-colonial nation-states of Great Zimbabwe (Zimbabwe) and Mapungubwe (Limpopo, South Africa); and common languages of TshiVhenda are spoken across the two countries, with Shangaan, Tsonga, Ndebele, Tswana, Sotho/Pedi, and Khoisan being common languages spoken between nationalities of the two countries, especially in Matabeleland South, Zimbabwe. In addition, the Venda grammar language shares similarities with Shona dialects, which are spoken in Zimbabwe. The study area, therefore, represents a classical example in which better social cohesion and community integration can be attempted showing the prospects for confronting and taming xenophobia, violence, and security to some extent, with such peaceful co-existence of people from different cultures and backgrounds, challenging, and extending the decolonial critique on post-apartheid and colonies violence (Ngcamu and Mantzaris, 2021; Furtado, 2022).

# 4.6. Complexities in tackling violence, crime, and safety in streetscapes and neighborhoodscapes

Efforts aimed at tackling violence, crime, and safety in streetscapes and neighborhoodscapes face multiple and complex challenges at all levels and geographic scales. These challenges should rather be viewed as opportunities rather than terminal

10.3389/frsc.2022.891215

barriers to solution generation. Potential solutions range from physical, social, economic, and environmental, to political. However, there are always limitations to social cohesion and integration as this is influenced by all stakeholders' willingness and readiness to engage in assimilation, emigration, semigration, or integration (Ballard, 2005). The spatial distribution of safety, security, and crime affecting both the public and private domains require a joint or one governance approach pitched generally at three levels:

- The city level, i.e., in respect of exploring and understanding better the socio-economic and spatial differences between areas and districts with a view to creating balanced, competitive, and self-sustaining and interlinked productive economies.
- Crime, safety, and security plus action, measures, strategies, spatial plans, interventions, and programmes should be focused on the scale to address the required area or district, sub-district, neighborhood, street, block, and precinct-level needs in terms of diversity, inclusivity, difference, and integration so that urban economic and social patterns, goods flow, commodities exchanges, and trade lines are not skewed in fewer or one district or area. This suggests the importance of differentiated and appropriate decentralized spatial targeting and balanced spatial development to foster a more stable, just, and equitable society in which the inequalities are reduced and brought to tolerable levels that do not spark and generate crime, safety, and security to spiral out of control and reach of curation by existing systems and machinery in place meant to resolve the problem.
- The public space level and realms should be planned, designed, and revitalized in terms of the dynamics of multiple and changing activities, users, and supporting the sustainable environment use and ecosystems of both public and private spaces. The participatory approach is central to generating solutions that are transparent, comprehensive, and inclusive of everyone.

# 4.7. Study limitations and areas for future research

Crime, safety, and security in blockscapes, streetscapes, and neighborhoodscapes are complex social, economic, environmental, physical, and political phenomena that require cross-cutting and integrated spatial planning, environmental design, and reassurance policing, including community policing to reduce the problem. However, crime, safety, and security can be viewed as an extension of the socio-economic and development inequalities and disparities that require sharper and better structured national, regional, and local spatial growth and development frameworks, plans, and programmes, aimed at tackling the root causes and creating sustainable platforms for efforts by the police to be meaningful and appreciated. This study did not cover the following aspects that can be the focus of future studies and investigations:

- The current study was more of a temporal scoping study and conducting a longitudinal study covering the study area for a long time could be very revealing in terms of findings and policy making. In addition, this study was a case study of Louis Trichardt's new town residential suburb. A full-scale study of Makhado may be exciting, together with comparative district, provincial, and national studies.
- Thematic study on crime, safety, and security of gender, youths, aged, lesbian, gay, bisexual, transgender, and queer (LGBTQ), and persons with disabilities is a potential area for further studies at the local, national, and international levels.
- A detailed CPTED study that seeks to gain a deeper understanding in terms of the urban planning, design, and management of the blocks, neighborhoods, towns, and other towns could also provide interesting insights.
- The study did not tackle safety, security, and crime in informal settlements and neighborhoods, urban decay, or blighted inner city residential areas. Future research can explore these aspects for policy planning, design, management, and learning,

However, an attendant but important aim of this study was to stimulate and focus the debate on this important topic with a view to encouraging continued discussion, dialogues, debate, and studies to better inform policy and planning. In addition, given that the study was conducted on operation dudula<sup>1</sup> in the South and is a movement in which inequality is at the center of initiatives to remove illegal/undocumented migrants in South Africa. A follow-up study telescoping the movement and how the narrative has played out in the study area and other parts of South Africa is an area for further research.

# 5. Concluding remarks

The study has the advanced policy and planning implications for further entrenching enhanced safety, security, and crime in the existing and future design and development of residential areas in the study area. The study has concluded that the needs, barriers, and solutions of safety, security, and crime for creating safer and (re)configured streetscapes and neighborhoodscapes are complex and multidimensional

<sup>1 &</sup>quot;Dudula" means to "force out" or "knock down" in isiZulu and, therefore, refers to the movement's goal and target as to expel immigrants especially undocumented/illegal immigrants from South Africa.

matters. Potential action and measures that have been implemented to date include (re)solving improvements including crime prevention through environmental design, neighborhood design, surveillance, homeownership potential development; social interaction, and improvement in the concepts of territoriality, surveillance, and integrated policing and neighborhood watchdog cooperation, collaboration, and partnership (Atkinson and Flint, 2004; Atkinson and Ho, 2020; Brower, 2020; Makinde, 2020; Morales et al., 2021). However, the challenge with current efforts and attempts is that instead of facilitating social cohesion and integration of communities and societies, such privatization and securitization of public spaces through strong private, social, and community groups/associations has tended to internalize and domesticate new forms of "apartheid," "segregation and fragmentation." While in the study area, given the area's predominantly cosmopolitan and multi-racial nature, the private, social, and community groups/associations have tended to operate above racial and xenophobic lines, providing evidence that socio-economic inequalities challenges in any area can be addressed without fanning and drawing appeal to xenophobia, violence, and crime; however, this is not the case in other areas of South Africa, especially low-income residential neighborhoods. Developing xenophobia, violence, and crime safe places, and spaces (both physical and virtual) including creating platforms, theater, and drama platforms to address and debate openly the challenges of xenophobia, violence, and crime are critical areas requiring continuous development. Workshops, seminars, webinars, round-table discussions, and pilot and demonstration projects that showcase the beauty of economies of scale as contrasted to diseconomies of scale; advantages of stable economies vs. fragile and broken economies; perceived advantages and disadvantages of xenophobia, violence, and crime in the short, medium, and long term, including incorporating inter-generational conversations and voices, piloting and retrofitting blockscapes, streetscapes, neighborhoodscapes, and sprucing up urban design and spatial planning interventions to have in-built and targeted xenophobia, violence, and crime fighting back and building better community systems are critical. There is a need to institutionalize, rationalize, align, and internalize xenophobia forums and dialogue groups not as an *ad hoc* and knee jerk reaction to each and every isolated xenophobia violent event but be a strategic, operational, and tactical social building, community integration tool and strategy that constitute part of the growth and development milieu of an area such as housing upgrading programmes and projects in low-income areas, extension of care and humanitarian training components in executing expanded public works programme, international training on CPTED for police and community liaison officers as ways of encouraging community ethics of care, humanity, safe home design, and places and neighborhoods in low-income groups/areas. Addressing the safety, security, and crime issues can also be made by harnessing the advantages of the Fourth Industrial Revolution. The mobilities turn and impact of drones and big data in terms of smart homes, smart places, and culture management are key issues that require further investigation for better understanding and tackling the need for building resilient and safer environments. This may entail the need to up-scale the application and piloting of smart urban and rural safe environments and communities in tackling crime at all levels. In this context, the (co)production of knowledge, information, and innovation should transcend traditional disciplines and bilateral relationships with interested stakeholders to have improved relationships among public service clients and other stakeholders (Manzi and Smith-Bowers, 2005; Bovaird and Loeffler, 2012).

# Data availability statement

The original contributions presented in the study are included in the article/supplementary material, further inquiries can be directed to the corresponding author.

## Ethics statement

Ethical review and approval was not required for the study on human participants in accordance with the local legislation and institutional requirements. The patients/participants provided their written informed consent to participate in this study.

### Author contributions

The author confirms being the sole contributor of this work and has approved it for publication.

## Acknowledgments

The communities, key informants, and stakeholders from Makhado Local Municipality are greatly appreciated. The peer reviewers for constructive criticism resulted in tremendous improvement of the final published article. Dr. Beacon Mbiba and Prof. Thulisile N. Mphambukeli for encouraging me to contribute.

# **Conflict of interest**

The author declares that the research was conducted in the absence of any commercial or financial relationships that could be construed as a potential conflict of interest.

# Publisher's note

All claims expressed in this article are solely those of the authors and do not necessarily represent those of their affiliated

organizations, or those of the publisher, the editors and the reviewers. Any product that may be evaluated in this article, or claim that may be made by its manufacturer, is not guaranteed or endorsed by the publisher.

## References

Adugna, M. T., and Italemahu, T. Z. (2019). Crime prevention through community policing interventions: evidence from Harar City, Eastern Ethiopia. *Humaniora* 31, 326. doi: 10.22146/jh.44206

Agbola, T. (1997). The Architecture of Fear: Urban Design and Construction Response to Urban Violence in Lagos, Nigeria. Geneva: Ifra. doi: 10.4000/books.ifra.485

Akesson, B., and Basso, A. R. (2022). From Bureaucracy to Bullets: Extreme Domicide and the Right to Home. New Brunswick, NJ: Rutgers University Press. doi: 10.36019/9781978802759

Al-Ghiyadh, M. A.-K., and Al-Khalifaji, S. J. N. (2021). "The role of urban planning and urban design on safe cities," in: *IOP Conference Series: Materials Science and Engineering* (Tokyo: IOP Publishing), 012065. doi: 10.1088/1757-899X/1058/1/012065

Alvi, M. (2016). A Manual for Selecting Sampling Techniques in Research. Karachi: University of Karachi, Iqra University. Available online at: https://mpra.ub.uni-muenchen.de/70218/ (accessed September 10, 2022).

Appadurai, A. (1996). *Modernity At Large: Cultural dimensions of Globalization*. Minneapolis, MN: University of Minnesota Press.

Appadurai, A. (2010). How histories make geographies. J. Transcult. Stud. 1, 4–13. doi: 10.11588/ts.2010.1.6129

Appleyard, D. (1979a). Home. Architect. Assoc. Q. 11, 4–20. doi: 10.1353/chq.0.0190

Appleyard, D. (1979b). The environment as a social symbol: Within a theory of environmental action and perception. *J. Am. Plan. Assoc.* 45, 143–153. doi: 10.1080/01944367908976952

Argandoña, A. (2018). *The Home: Multidisciplinary Reflections*. Working Paper, WP-1183-E. University of Navarra, Madrid, Spain.

Aston, E., Wells, H., Bradford, B., and O'Neill, M. (2022). "Technology and police legitimacy," in *Policing in Smart Societies*, eds A. Verhage, M. Easton, and S. De Kimpe (Cham: Palgrave Macmillan), 43–68.

Atkinson, R., and Flint, J. (2004). Fortress UK? Gated communities, the spatial revolt of the elites and time-space trajectories of segregation. *Housing Stud.* 19, 875–892. doi: 10.1080/0267303042000293982

Atkinson, R., and Ho, H. K. (2020). "Segregation and the urban rich: enclaves, networks and mobilities," in *Handbook of Urban Segregation*, ed S. Musterd (Cheltenham: Edward Elgar Publishing).

Babbie, E. (2001). The Practice of Social Research, 9th edn, Belmont, CA: Wadsworth/Thomson.

Babbie, E. R. (2020). *The Practice of Social Research, Cengage Learning*. Boston: Chapman University.

Ballard, R. (2005). Bunkers for the Psyche: How Gated Communities Have Allowed the Privatisation of Apartheid in Democratic South Africa. Cape Town: Isandla Institute.

Bank, L. J. (2019). City of broken dreams: myth-making, nationalism and the university in an African motor city (Ph.D. dissertation). York University, Toronto, ON.

Beck, A., and Chistyakova, Y. (2002). Crime and policing in post-Soviet societies: bridging the police/public divide. *Policing Soc.* 12, 123–137. doi: 10.1080/10439460290002677

Beck, A., and Robertson, A. (2003). Crime in Russia: exploring the link between victimisation and concern about crime. *Crime Prev. Commun. Saf.* 5, 27–46. doi: 10.1057/palgrave.cpcs.8140137

Beck, A., and Willis, A. (1995). Crime and Security: Managing the Risk to Safe Shopping. Cham: Springer.

Beck, B. (2019). Broken windows in the cul-de-sac? Race/ethnicity and quality-of-life policing in the changing suburbs. *Crime Delinq.* 65, 270–292. doi: 10.1177/0011128717739568

Bentham, J. (1830). The Rationale of Punishment. London: Robert Heward.

Bentham, J. (1843a). The Works of Jeremy Bentham. Vol. 1. Edinburgh: William Tait.

Bentham, J. (1843b). The Works of Jeremy Bentham. Vol. 4. Edinburgh: William Tait.

Blandy, S. (2018). Gated communities revisited: defended homes nested in security enclaves. *People Place Policy* 11, 136–142. doi: 10.3351/ppp.2017.2683778298

Boboyorov, H. (2018). "If It Happens Again": everyday responses of the ruszabon to existential dangers in Dushanbe. *Int. Q. Asian Stud.* 49, 61–82.

Bovaird, T., and Loeffler, E. (2012). From engagement to co-production: the contribution of users and communities to outcomes and public value. *VOLUNTAS Int. J. Vol. Nonprofit Organ.* 23, 1119–1138. doi: 10.1007/s11266-012-9309-6

Branic, N., and Kubrin, C. E. (2018). *Gated Communities and Crime in the United States, eScholarship.* New York, NY: University of California.

Breetzke, G. D. (2018). The concentration of urban crime in space by race: evidence from South Africa. *Urban Geogr.* 39, 1195–1220. doi: 10.1080/02723638.2018.1440127

Brower, S. (2020). Neighbors and Neighborhoods: Elements of Successful Community Design. London: Routledge. doi: 10.4324/9781351179126

Buus, S. (2009). Hell on earth: threats, citizens, and the state from Buffy to Beck. Cooper. Conflict 44, 400-419. doi: 10.1177/0010836709344446

Chakwizira, J., Bikam, P., and Adeboyejo, T. A. (2018a). Different strokes for different folks: access and transport constraints for public transport commuters in Gauteng Province, South Africa. *Int. J. Traffic Transp. Eng.* 8, 58–81. doi: 10.7708/ijtte.2018.8(1).05

Chakwizira, J., Bikam, P., and Adeboyejo, T. A. (2018b). Restructuring Gauteng City Region in South Africa: Is a Transportation Solution the Answer? An Overview of Urban and Regional Planning. London: IntechOpen, 83–103. doi: 10.5772/intechopen.80810

Chakwizira, J., Bikam, P. and Adeboyejo, T. A. (2021). "Access and constraints to commuting for persons with disabilities in Gauteng Province, South Africa," in *Urban Inclusivity in Southern Africa. The Urban Book Series*, eds H. H. Magidimisha-Chipungu and L. Chipungu (Cham: Springer), 347–394. doi: 10.1007/978-3-030-81511-0\_17

Chiodi, S. I. (2016). Crime prevention through urban design and planning in the smart city era: the challenge of disseminating CP-UDP in Italy: learning from Europe. *J. Place Manage. Dev.* 9, 137–152. doi: 10.1108/JPMD-09-2015-0037

Chirikure, S., and Pikirayi, I. (2008). Inside and outside the dry stone walls: revisiting the material culture of Great Zimbabwe. *Antiquity* 82, 976–993. doi: 10.1017/S0003598X00097726

Clough, G. W. (1999). *Building Learning Communities*. Atlanta: Georgia Tech Faculty Club.

Coetzer, C. (2003). Crime Prevention in Neighbourhoods (Ph. D. thesis). Pretoria: UNISA. Available online at: http://hdl.handle.net/10500/2185 (accessed September 5, 2022).

Coetzer, C. (2011). *MA Criminology*. Crime Information Analysis Centre, South African Police Service. Pretoria: UNISA.

Courtney, P. (2018). Armies, Militias and Urban Landscapes: England, France and the Low Countries 1500–1900. Cities in the World, 1500–2000. New York, NY: Routledge.

Cozens, P. (2015). Crime and Community Safety: Challenging the Design Consensus. The Routledge Handbook of Planning for Health and Well-Being. New York, NY: Routledge.

Cozens, P., Love, T., and Davern, B. (2019). Geographical juxtaposition: a new direction in CPTED. Social Sci. 8, 252. doi: 10.3390/socsci8090252

Cozens, P. M., Saville, G., and Hillier, D. (2005). Crime prevention through environmental design (CPTED): a review and modern bibliography. *Property Manage*. 23, 328–356. doi: 10.1108/02637470510631483

Davis, D. E. (2012). Urban Violence, Quality of Life, and the Future of Latin American Cities: The Dismal Record So Far and the Search for New Analytical Frameworks to Sustain the Bias Towards Hope. Latin American Urban Development into the 21st Century. Cham: Springer. doi: 10.1057/9781137035134.0009

Dlodlo, N., Mbecke, P., Mofolo, M., and Mhlanga, M. (2015). "The internet of things in community safety and crime prevention for South Africa," in *Innovations and Advances in Computing, Informatics, Systems Sciences, Networking and Engineering*, eds T. Sobh and K. Elleithy (Cham: Springer). doi: 10.1007/978-3-319-06773-5\_71

Dunn, M. (1996). *Teamwork: An Effective Solution for Community Problems* (Dissertation). Kalamazoo College, Michigan. Available online at: http://hdl. handle.net/10920/25709 (accessed September 1, 2022).

Eagle, G. (2015). Crime, fear and continuous traumatic stress in South Africa: what place social cohesion? *Psychol. Soc.* 49, 83–98. doi: 10.17159/2309-8708/2015/n49a7

Ehwi, R. J. (2021). Walls within walls: examining the variegated purposes for walling in Ghanaian gated communities. *Housing Stud.* 2021, 1–22. doi: 10.1080/02673037.2021.1900795

Ejoke, U. P., and Ani, K. J. (2017). Historical and theoretical analysis of xenophobia in South Africa. J. Gender Inform. Dev. Africa (JGIDA) 6, 163–185. doi: 10.31920/2050-4284/2017/v6n1\_2a8

Elden, S. (2007). Rethinking governmentality. Polit. Geogr. 26, 29-33. doi: 10.1016/j.polgeo.2006.08.001

England, M. (2008). When 'good neighbors' go bad: territorial geographies of neighborhood associations. *Environ. Plan. A Econ. Space* 40, 2879–2894. doi: 10.1068/a39258

Eugene, M., Hughes, G., and Munice, J. (2003). Criminological Perspectives: Essential Readings. Sage Publications: California, CA.

Farinmade, A. A., Soyinka, O. A., and Siu, K. W. M. (2018). "Urban safety and security in lagos metropolis, Nigeria: CCTV inclusive design for sustainable urban development," in *Handbook of Research on Urban Governance and Management in the Developing World.*, eds J. Mugambwa and M. Katusiimeh (Hershey, PA: IGI Global). doi: 10.4018/978-1-5225-4165-3.ch011

Fema. (2007). Risk management series: Site and Urban Design for Security: Guidance against Potential Terrorist Attacks, US. Oakland, CA: Department of Homeland Security, Federal Emergency Management Agency (FEMA), Earthquake Engineering Research Institute (EERI). Available online at: https://www.fema.gov/media-library/assets/documents/12746 (accessed March 8, 2022).

Fennelly, L., and Perry, M. (2018). CPTED and Traditional Security Countermeasures: 150 Things You Should Know. Danvers: CRC Press. doi: 10.1016/B978-0-12-809485-3.00001-6

Flyvbjerg, B., Richardson, T., Allmendinger, I. P., and Tewdr-Jones, M. (2002). *Planning and Foucault. Planning Futures: New Directions for Planning Theory*. New York, NY: Routledge, 44–63.

Frimpong, L. K. (2016). Geography of fear of crime: examining intra-urban differentials in Sekondi-Takoradi Metropolis, Ghana. *Ghana J. Geogr.* 8, 79–102.

Frühling, H., and Cancina, A. (2005). *Community and Problem-Solving Policing*. Latin America and the Caribbean Region: World Bank, Water, Disaster Management, and Urban Development Group.

Furtado, H. T. (2022). Confronting the gated community: towards a decolonial critique of violence beyond the paradigm of war. *Rev. Int. Stud.* 48, 91–110. doi: 10.1017/S026021052100022X

Glebbeek, M.-L., and Koonings, K. (2016). Between Morro and Asfalto. Violence, insecurity and socio-spatial segregation in Latin American cities. *Habitat Int.* 4, 3–9. doi: 10.1016/j.habitatint.2015.08.012

Harrison, P., and Huchzermeyer, M. (2003). *Confronting Fragmentation: Housing and Urban Development in a Democratising Society.* Cape Town, South Africa: Juta and Company Ltd.

Hughes, G. (2022). Crime, Violence and Modernity: Connecting Classical and Contemporary Practice in Sociological Criminology. New York, NY: Routledge. doi: 10.4324/9781003168836

Iliyasu, I. I., Abdullah, A., and Marzbali, M. H. (2022). Urban morphology and crime patterns in urban areas: a review of the literature. *Malaysian J. Sustain. Environ.* 9, 213–242. doi: 10.24191/myse.v9i1.17301

Iqbal, A., and Ceccato, V. (2016). Is CPTED useful to guide the inventory of safety in parks? A study case in Stockholm, Sweden. *Int. Criminal Just. Rev.* 26, 150–168. doi: 10.1177/1057567716639353

Ismailbekova, A. (2020). "Securing the future of children and youth: Uzbek private kindergartens and schools in Osh," in *Surviving Everyday Life: The Securityscapes of Threatened People in Kyrgyzstan*, eds M. V. Boemcken, N. Bagdasarova, A. Aksana Ismailbekova, and C. Schette (Bristol: Bristol University Press), 71. doi: 10.1332/policypress/9781529211955.003.0004

Jacobs, J. (1961). The Death and life of Great American Cities. New York, NY: Random House Inc.

Jalili, M., Einifar, A., Madini, R., and Judd, B. (2021). The effects of residential communities' physical boundaries on residents' perception of fear of crime: a comparison between gated, perceived gated, and non-gated communities in Ekbatan Neighborhood, Tehran. J. Iran. Architect. Urban. 12, 189–204. doi: 10.30475/isau.2021.196767.1273

Jiang, B., Mak, C. N. S., Zhong, H., Larsen, L., and Webster, C. J. (2018). From broken windows to perceived routine activities: examining impacts of environmental interventions on perceived safety of urban alleys. *Front. Psychol.* 9, 2450. doi: 10.3389/fpsyg.2018.02450

Johnston, K., Ver Hoef, J. M., Krivoruchko, K., and Lucas, N. (2001). Using ArcGIS Geostatistical Analyst. California: Esri Redlands.

Johnston, R. J. (2001). "Neighbourhood," in *Dictionary of Human Geography*, eds R. J. Johnston, D. Gregory, G. Pratt, and M. Watts (Oxford: Blackwell), 540.

Jordan, T. (2018). Campus behavior coordinators' perspectives of student discipline among females in middle school (Ph.D. Thesis). Columbia: Walden University.

Judd, B. (2004). Linkages Between Housing, Policing and Other Interventions for Crime and Harassment Reduction in Areas With Public Housing Concentrations. Melbourne, VIC: Australian Housing and Urban Research Institute.

Judd, B., Samuels, R., and Barton, J. (2005). "The effectiveness of strategies for crime reduction in areas of public housing concentration," in *State of Australian Cities Conference*, vol. 30 (Brisbane, Australia).

Judd, D. (1994). Urban Violence and Enclave Politics: Crime as Text, Race as Subtext. Managing Divided Cities. Staffordshire: Ryburn Publishing, 160–175.

Jürgens, U., and Gnad, M. (2002). Gated communities in South Africaexperiences from Johannesburg. *Environ. Plan. B Plann. Design* 29, 337–353. doi: 10.1068/b2756

Kalina, M. R., Mbereko, A., Maharaj, B., and Botes, A. (2019). Subsistence marine fishing in a neoliberal city: a political ecology analysis of securitization and exclusion in Durban, South Africa. *J. Polit. Ecol.* 26, 363–380. doi: 10.2458/v26i1.23008

Karreth, A. K. (2019). Community policing amidst diversity: exploring the role of inter-group trust in two Cape Town neighbourhoods. J. Mod. African Stud. 57, 497–517. doi: 10.1017/S0022278X19000478

Kelling, G. L., and Wilson, J. Q. (1982). Broken windows. Atlantic Monthly 249, 29-38.

Kent, J., and Wheeler, A. (2016). What can built environment and health professionals learn from crime prevention in planning? Introducing 'HPTED'. *Urban Policy Res.*34, 39–54. doi: 10.1080/08111146.2015.1034852

Kerr, P., Durrheim, K., and Dixon, J. (2019). Xenophobic violence and struggle discourse in South Africa. J. Asian African Stud. 54, 995–1011. doi: 10.1177/0021909619851827

Kurwa, R. (2019). Building the digitally gated community: the case of Nextdoor. Surv. Soc. 17, 111–117. doi: 10.24908/ss.v17i1/2.12927

Lamb, G. (2019). Social cohesion and violence in South Africa: constructing a puzzle with missing pieces. *Crime Law Soc. Change* 72, 365–385. doi: 10.1007/s10611-019-09828-7

Landman, K. (2000). Gated Communities and Urban Sustainability: Taking a Closer Look at the Future. Pretoria: CSIR.

Landman, K. (2020). Gated Communities in South Africa: An Emerging Paradox. Urban Geography in South Africa. Cham: Springer.

Landman, K., and Koen, R. (2003). A National Survey of Gated Communities in South Africa. Pretoria: CSIR.

Laufs, J., and Borrion, H. (2021). Technological innovation in policing and crime prevention: practitioner perspectives from London. *Int. J. Police Sci. Manag.* 2021, 14613557211064053. doi: 10.21428/cb6ab371.4cdca447

Lawanson, T., Salau, T., and Yadua, O. (2013). Conceptualizing the liveable African city. J. Construct. Project Manage. Innov. 3, 573–588.

Lee, J. S., Park, S., and Jung, S. (2016). Effect of crime prevention through environmental design (CPTED) measures on active living and fear of crime. *Sustainability* 8, 872. doi: 10.3390/su8090872

Leeds, D. E., Pansters, W., Rozema, R., Rodgers, D. D., Moser, C., Mcilwaine, D. C., Degregori, C. I., and Briceno-Leon, R. (2008). *Fractured Cities: Social* 

Exclusion, Urban Violence and Contested Spaces in Latin America. New York, NY: Bloomsbury Publishing.

Lemanski, C. (2006). Residential responses to fear (of crime plus) in two Cape Town suburbs: implications for the post-apartheid city. J. Int. Dev. 18, 787–802. doi: 10.1002/jid.1314

Li, X., Lu, R., Liang, X., Shen, X., Chen, J., and Lin, X. (2011). Smart community: an internet of things application. *IEEE Commun. Mag.* 49, 68–75. doi: 10.1109/MCOM.2011.6069711

Low, S. M. (2003). Behind the Gates: Life, Security, and the Pursuit of Happiness in Fortress America. New York: Routledge.

Low, S. M. (2008a). The Gated Community as Heterotopia. Heterotopia and the City: Public Space in a Postcivil Society. New York: Routlegdge, 153–163.

Low, S. M. (2008b). Fortification of residential neighbourhoods and the new emotions of home. *Housing Theory Soc.* 25, 47-65. doi: 10.1080/14036090601151038

Low, S. M. (2009). Towards an anthropological theory of space and place. Semiotica 175, 21-37. doi: 10.1515/semi.2009.041

Low, S. M. (2017). Security at home: how private securitization practices increase state and capitalist control. *Anthropol. Theory* 17, 365–381. doi: 10.1177/1463499617729297

MacAllister, I., Johnston, R. J., Pattie, C. J., Tunstall, H., Dorling, D. F., and Rossiter, D. J. (2001). Class dealignment and the neighbourhood effect: Miller revisited. Br. J. Polit. Sci. 31, 41–59. doi: 10.1017/S0007123401000035

Maguire, E. R., Johnson, D., Kuhns, J. B., and Apostolos, R. (2017). The effects of community policing on fear of crime and perceived safety: findings from a pilot project in Trinidad and Tobago. *Policing Soc.* 29, 491–510. doi: 10.1080/10439463.2017.1294177

Makinde, O. (2014). Neighbourhood safety in selected gated communities in Ibadan, Oyo-State, Nigeria (Unpublished MPhil Thesis). Department of Architecture, Obafemi Awolowo University, Osun State.

Makinde, O. O. (2020). The correlates of residents' perception of safety in gated communities in Nigeria. *Social Sci. Human. Open.* 2, 100018. doi: 10.1016/j.ssaho.2020.100018

Malette, S. (2009). Foucault for the Next Century: Eco-Governmentality. A Foucault for the 21st Century: Governmentality, Biopolitics and Discipline in the New Millennium, eds S. Binkley and J. Capetillo-Ponce (Newcastle upon Tyne: Cambridge Scholars Publishing), 221–239.

Manzi, T., and Smith-Bowers, B. (2005). Gated communities as club goods: segregation or social cohesion? *Hous. Stud.* 20, 345–359. doi: 10.1080/0267303042000331817

Marcus, C. C. (1976). "The house as symbol of self," in *Environmental Psychology*, eds W. H. Ittelson, R. G. Rivlin and H. Proshansky (New York: Holt, Rinehart and Winston), 435–448.

Marcus, C. C. (2006). House as a Mirror of Self: Exploring the Deeper Meaning of Home. New York, NY: Nicolas-Hays, Inc.

Marcus, C. C. (1997). House as a Mirror of Self: Exploring the Deeper Meaning of Home. New York, NY: Conari Press.

Marzbali, M. H., Abdullah, A., Ignatius, J., and Tilaki, M. J. M. (2016). Examining the effects of crime prevention through environmental design (CPTED) on residential burglary. *Int. J. Law Crime Just.* 46, 86–102. doi: 10.1016/j.ijlcj.2016.04.001

Mashhadi Moghadam, S. N., and Rafieian, M. (2019). If Foucault were an urban planner: an epistemology of power in planning theories. *Cogent Arts Human.* 6, 1592065. doi: 10.1080/23311983.2019.1592065

Masuku, B. (2018). Factors associated with fear of crime in low socio-economic status communities in Johannesburg (Masters dissertation). Johannesburg: University of Johannesburg.

Matlala, R. L. (2018). Defining e-policing and smart policing for law enforcement agencies in Gauteng Province. *Acta Criminol. African J. Criminol. Victimol.* 31, 136–148.

Mbamali, I., and Okotie, A. (2012). An assessment of the threats and opportunities of globalization on building practice in Nigeria. *Am. Int. J. Contemp. Res.* 2, 4. Available online at: https://ssrn.com/abstract=2128050 (accessed December 31, 2022).

Mihinjac, M., and Saville, G. (2019). Third-generation crime prevention through environmental design (CPTED). *Social Sci.* 8, 182. doi: 10.3390/socsci8060182

Millie, A. (2010). Whatever happened to reassurance policing? *Policing* 4, 225–232. doi: 10.1093/police/paq031

Millie, A. (2012). Police stations, architecture and public reassurance. Br. J. Criminol. 52, 1092-1112. doi: 10.1093/bjc/azs037

Millie, A. (2014). Reassurance Policing and Signal Crimes. Encyclopedia of Criminology and Criminal Justice. Cham: Springer. doi: 10.1007/978-1-4614-5690-2\_194

Millie, A., and Herrington, V. (2005). Bridging the gap: understanding reassurance policing. *Howard J. Crim. Just.* 44, 41–56. doi: 10.1111/j.1468-2311.2005.00354.x

Millie, A., and Wells, H. (2019). Introduction: Contemporary Policing and Non-Warranted Volunteering. New York, NY: Taylor and Francis.

Milliken, J. (2016). "Urban safety and security: lessons from the last two decades and emergent issues," in Synthesis Report of the Conference-Reviewing the State of Safety in World Cities: Safer Cities.

Minichiello, V., Aroni, R., and Hays, T. N. (2008). In-Depth Interviewing: Principles, Techniques, Analysis. London: Pearson Education Australia.

Minichiello, V., Browne, J., and Kendig, H. (2000). Perceptions and consequences of ageism: views of older people. *Ageing Soc.* 20, 253–278. doi: 10.1017/S0144686X99007710

Minnery, J. R., and Lim, B. (2005). Measuring crime prevention through environmental design. J. Architect. Plan. Res. 2005, 330-341.

Morales, E. R., Atkinson, R., and Higgins, K. (2021). Road-gate-enclosure: elite securityscapes in London and Mexico City. J. Urban Des. 2021, 1–20. doi: 10.1080/13574809.2021.1997141

Morgan, L. J. (2013). Gated communities: institutionalizing social stratification. Geogr. Bull. 54, 24–36.

Moyo, I., and Nshimbi, C. C. (2020). "The construction of African immigrants in contemporary South Africa and social cohesion: reflections on the role of the media," in *Pan Africanism, Regional Integration and Development in Africa* (Cham: Palgrave Macmillan), 181–197. doi: 10.1007/978-3-030-34296-8\_10

Muiga, J., and Rukwaro, R. (2016). Satisfaction of Residents With Gated Community Lifestyle: The Case of Nairobi County. Kenya: University of Nairobi.

Müller-Mahn, D., Everts, J., and Stephan, C. (2018). Riskscapes revisitedexploring the relationship between risk, space and practice. *Erdkunde* 72, 197–214. doi: 10.3112/erdkunde.2018.02.09

Musyoka, M. C., Gakuu, C., and Kyalo, D. N. (2017). Influence of technological environment on performance of gated community housing projects in Nairobi County, Kenya. *Eur. Sci. J.* 13, 11–43. doi: 10.19044/esj.2017.v13n11p43

Nel, V. (2016). Spluma, zoning and effective land use management in South Africa. Urban Forum 27, 79–92. doi: 10.1007/s12132-015-9265-5

Ngcamu, B. S., and Mantzaris, E. (eds). (2021). "Social cohesion and social justice: can they solve xenophobic attacks?," in *Addressing Xenophobia in South Africa: Drivers, Responses and Lessons from the Durban Untold Stories* (Bingley: Emerald Publishing Limited), 187–199. doi: 10.1108/978-1-80262-479-3202 11010

Nightingale, C. H. (2012). Segregation: A Global History of Divided Cities. Chicago: University of Chicago Press. doi: 10.7208/chicago/9780226580777.001.0001

Oestmann, K., and Korschinek, A. M. (2020). "How to live with a female body: securityscapes against sexual violence and related interpretation patterns of Kyrgyz women," in *Surviving Everyday Life: The Securityscapes of Threatened People in Kyrgyzstan* (Bristol: University of Bristol), 131–54. doi: 10.2307/j.ctv1453m1q.12

Oh, G., Ren, L., and He, P. (2019). Social disorder and residence-based fear of crime: the differential mediating effects of police effectiveness. *J. Crimin. Just.* 63, 1–11. doi: 10.1016/j.jcrimjus.2019.05.001

Olajide, S. E., and Lizam, M. (2016). Gated communities and property fencing: a response to residential neighbourhood crime. *Br. J. Educ. Soc. Behav. Sci.* 13, 1–9. doi: 10.9734/BJESBS/2016/21796

Omurov, N. (2017). Identity disclosure as a securityscape for LGBT people. *Psychol. Russia State Art.* 10, 63–86. doi: 10.11621/pir.2017.0205

Owusu, G., Wrigley-Asante, C., Oteng-Ababio, M., and Yaa Owusu, A. (2015). Crime prevention through environmental design (CPTED) and builtenvironmental manifestations in Accra and Kumasi, Ghana. *Crime Prev. Commun. Saf.* 17, 249–269. doi: 10.1057/cpcs.2015.8

Paasche, T. F., and Sidaway, J. D. (2021). *Transecting Securityscapes: Dispatches From Cambodia, Iraq, and Mozambique*. Athens: University of Georgia Press.

Park, S.-M., Lu, H., Donnelly, J. W., and Hong, Y.-O. (2021). Untangling the complex pathways to confidence in the police in South Korea: a stepwise multilevel structural equation modeling analysis. *Asian J. Criminol.* 16, 145–164. doi: 10.1007/s11417-020-09321-4

Perez, D. F., Nie, J. X., Ardern, C. I., Radhu, N., and Ritvo, P. (2013). Impact of participant incentives and direct and snowball sampling on survey response rate in an ethnically diverse community: results from a pilot study of physical activity and the built environment. J. Immigr. Minor. Health 15, 207–214. doi: 10.1007/s10903-011-9525-y

Philo, C., Parr, H., and Burns, N. (2017). The rural panopticon. J. Rural Stud. 51, 230–239. doi: 10.1016/j.jrurstud.2016.08.007

Potts, D. (2020). Broken Cities: Inside the Global Housing Crisis. London: Bloomsbury Publishing. doi: 10.5040/9781350218789

Povey, K. (2001). Open All Hours: A Thematic Inspection Report on the Role of Police Visibility and Accessibility in Public Reassurance, Great Britain. HM Inspectorate of Constabulary.

Pridmore, J., Mols, A., Wang, Y., and Holleman, F. (2019). Keeping an eye on the neighbours: police, citizens, and communication within mobile neighbourhood crime prevention groups. *Police J.* 92, 97–120. doi: 10.1177/0032258X18768397

Putnam, R. D. (2000). Bowling Alone: The Collapse and Revival of American Community. New York, NY: Simon and schuster. doi: 10.1145/358916.361990

Quintal, D. (2006). *Gated communities in Sydney: a search for security, bachelor of town planning* (Thesis). The University of the New South Wales, Faculty of the Built Environment, Australia.

Quraishi, M. (2020). 'Criminology' in Malaysia. Towards a Malaysian Criminology. London: Springer. doi: 10.1057/978-1-137-49101-5\_3

Ratcliffe, J. H., Groff, E. R., Sorg, E. T., and Haberman, C. P. (2015). Citizens' reactions to hot spots policing: impacts on perceptions of crime, disorder, safety, and police. *J. Exp. Criminol.* 11, 393–417. doi: 10.1007/s11292-015-9230-2

Rose, N. (1993). Government, authority, and expertise in advanced liberalism. *Econ. Soc.* 22, 283–299. doi: 10.1080/03085149300000019

Rukus, J., Warner, M. E., and Zhang, X. (2018). Community policing: least effective where need is greatest. *Crime Delinq.* 64, 1858–1881. doi: 10.1177/0011128716686339

Sadd, S., and Grinc, R. (1994). "Innovative neighborhood oriented policing: an evaluation of community policing programs in eight cities," in *The Challenge of Community Policing: Testing the Promises* (Thousand Oaks, CA: Sage), 27–52. doi: 10.4135/9781483327006.n2

Salahub, J. E., Gottsbacher, M., and Boer, J. (2018). Social Theories of Urban Violence in the Global South: Towards Safe and Inclusive Cities. New York, NY: Routledge. doi: 10.4324/9781351254724

Salcedo, R. (2003). "Behind the gates: life, security, and the pursuit of happiness in Fortress America," in *EURE (Santiago), vol* 29, ed S. Low (New York: Routledge), 97–99. doi: 10.4067/S0250-71612003008700008

Samuels, R., and Judd, B. (2002). "Public housing estate renewal: Interventions and the epidemiology of victimisation," in *Housing, Crime and Stronger Communities Conference Convened by the Australian Institute of Criminology and the Australian Housing and Urban Research Institute, Melbourne*, 6–7.

Saraiva, M., Amante, A., Santos, H., and Ribeiro, P. (2021). Building a CPTED research culture in Portugal: a bibliometric and social network analysis. *Secur. J.* 34, 429–457. doi: 10.1057/s41284-020-00241-7

Sarhan, Q. I. (2020). Systematic survey on smart home safety and security systems using the Arduino platform. *IEEE Access* 8, 128362–128384. doi: 10.1109/ACCESS.2020.3008610

Scheider, M. C., Spence, D. L., and Mansourian, J. (2012). *The Relationship Between Economic Conditions, Policing, and Crime Trends*. Washington, DC: US Department of Justice.

Schuermans, N. (2016). On the Politics of Vision and Touch: Encountering Fearful and Fearsome Bodies in Cape Town, South Africa. Encountering the City. New York, NY: Routledge. doi: 10.4324/9781315579467-6

Security, T. C. O. S. D. F. P. (2021). Structural Design for Physical Security: State of the Practice. Reston, VA: American Society of Civil Engineers.

Smith, J. S. (2018). Explorations in Place Attachment. New York: Routledge. doi: 10.4324/9781315189611

Smith, T. A., and Charles, C. A. (2020). Residential Security: Gated Communities. Encyclopedia of Security and Emergency Management. Switzerland: Springer Nature. doi: 10.1007/978-3-319-69891-5\_231-1

Snyders, E., and Landman, K. (2018). Perceptions of crime hot-spots and real locations of crime incidents in two South African neighbourhoods. *Secur. J.* 31, 265–284. doi: 10.1057/s41284-017-0099-9

Sohn, D.-W. (2016). Residential crimes and neighbourhood built environment: assessing the effectiveness of crime prevention through environmental design (CPTED). *Cities* 52, 86–93. doi: 10.1016/j.cities.2015.11.023

Soltes, V., Stofkova, K. R., and Lenko, F. (2020). "Socio-economic consequences of globalization on the economic development of regions in the context of security," in SHS Web of Conferences, EDP Sciences. doi: 10.1051/shsconf/2020740 4026

Stummvoll, G. (2012). Governance through norms and standards: the normative force behind design-led crime prevention. *Criminol. Crim. Just.* 12, 377–396. doi: 10.1177/1748895812452280

Thani, S. K. S. O., Hashim, N. H. M., and Ismail, W. H. W. (2016). Surveillance by design: assessment using principles of crime prevention through environmental design (CPTED) in urban parks. *Proc. Social Behav. Sci.* 234, 506–514. doi: 10.1016/j.sbspro.2016. 10.269

Thuku, Z. K. (2021). Contribution of Non-State Actors to Community Policing in Urban Informal Settlements: A Case of Mlango Kubwa Ward, Nairobi City. Nairobi: Africa Nazarene University.

Todes, A., Dominik, T., and Hindson, D. (2002). From Fragmentation to Compaction? The Case of Durban, South Africa, Compact Cities. New York, NY: Routledge.

Turok, I. (2013). Transforming South Africa's divided cities: can devolution help? Int. Plan. Stud. 18, 168–187. doi: 10.1080/13563475.2013.774146

Valentine, D. (2016). The CIA as Organized Crime: How Illegal Operations Corrupt America and the World. Atlanta: SCB Distributors.

Valentine, G. (1989). The geography of women's fear. Area 1989, 385-390.

Valentine, M. B. (2022). Abetting a crime: a new approach. *Law Philos*. 2022, 1–24. doi: 10.1007/s10982-021-09434-6

Valetine, G. (1992). Images of danger: women's sources of information about the spatial distribution of male violence. *Area* 1992, 22–29.

Van Wyk, J., and Oranje, M. (2014). The post-1994 South African spatial planning system and Bill of Rights: a meaningful and mutually beneficial fit? *Plan. Theory* 13, 349–369. doi: 10.1177/1473095213511966

Von Boemcken, M. (2019). Smooth security. Creative adaptation, mimicry and deception in everyday securityscapes. *Crit. Stud. Secur.* 7, 91–106. doi: 10.1080/21624887.2019.1644049

Von Boemcken, M., and Bagdasarova, N. (2020). Surviving Everyday Life: The Securityscapes of Threatened People in Kyrgyzstan. Bristol: Policy Press. doi: 10.1332/policypress/9781529211955.001.0001

Von Boemcken, M., Boboyorov, H., and Bagdasarova, N. (2018). Living dangerously: securityscapes of Lyuli and LGBT people in urban spaces of Kyrgyzstan. *Central Asian Surv.* 37, 68–84. doi: 10.1080/02634937.2017.133 4627

Wagenaar, T. C., and Babbie, E. R. (2001). *Practicing Social Research: Guided Activities to Accompany the Practice of Social Research*. Belmont, CA: Wadsworth Publishing Company.

Wang, L., Lee, G., and Williams, I. (2019). The spatial and social patterning of property and violent crime in toronto neighbourhoods: a spatial-quantitative approach. *ISPRS Int. J. Geo-Inform.* 8, 51. doi: 10.3390/ijgi8010051

Wang, Y., Chau, C. K., NG, W., and Leung, T. (2016). A review on the effects of physical built environment attributes on enhancing walking and cycling activity levels within residential neighborhoods. *Cities* 50, 1–15. doi: 10.1016/j.cities.2015.08.004

Watson, V. (2009). Seeing from the South: Refocusing urban planning on the globe's central urban issues. *Urban Stud.* 46, 2259–2275. doi: 10.1177/0042098009342598

Wilson, J. Q., and Kelling, G. (1982). Broken windows. Atlantic Monthly 249, 29-38.

Wilson, J. Q., and Kelling, G. (1989). Making neighbourhoods safe. Atlantic Monthly 263, 46–52.

Wilson, J. Q., and Kelling, G. L. (2015). Broken Windows. The City Reader. New York: Routledge.

Wrigley-Asante, C. (2016). Gendered perception of crime and safety: Insights from different socio-economic urban neighbourhoods in Ghana. *Ghana J. Geogr.* 8, 103–123.

Yates, A., and Ceccato, V. (2020). "Individual and spatial dimensions of women's fear of crime: a Scandinavian study case," in *Crime and Fear in Public Places*, eds V. Ceccato and M. H. Nalla (New York, NY: Routledge). doi: 10.4324/9780429352775-18