TYPE Original Research
PUBLISHED 20 February 2023
DOI 10.3389/fmicb.2023.1122838



OPEN ACCESS

Danny Ionescu,
Leibniz-Institute of Freshwater Ecology
and Inland Fisheries (IGB), Germany

REVIEWED BY
Lijuan Ren,
Jinan University, China
María Victoria Quiroga,
National Scientific and Technical Research
Council (CONICET), Argentina

*CORRESPONDENCE
Baozhu Pan

☑ zhuzipan@xaut.edu.cn

SPECIALTY SECTION

This article was submitted to Aquatic Microbiology, a section of the journal Frontiers in Microbiology

RECEIVED 13 December 2022 ACCEPTED 06 February 2023 PUBLISHED 20 February 2023

CITATION

Huang Z, Pan B, Soininen J, Liu X, Hou Y and Liu X (2023) Seasonal variation of phytoplankton community assembly processes in Tibetan Plateau floodplain. *Front. Microbiol.* 14:1122838. doi: 10.3389/fmicb.2023.1122838

COPYRIGHT

© 2023 Huang, Pan, Soininen, Liu, Hou and Liu. This is an open-access article distributed under the terms of the Creative Commons Attribution License (CC BY). The use, distribution or reproduction in other forums is permitted, provided the original author(s) and the copyright owner(s) are credited and that the original publication in this journal is cited, in accordance with accepted academic practice. No use, distribution or reproduction is permitted which does not comply with these terms.

Seasonal variation of phytoplankton community assembly processes in Tibetan Plateau floodplain

Zhenyu Huang¹, Baozhu Pan¹*, Janne Soininen², Xinyuan Liu¹, Yiming Hou¹ and Xing Liu¹

¹State Key Laboratory of Eco-Hydraulic in Northwest Arid Region of China, Xi'an University of Technology, Xi'an, Shanxi, China, ²Department of Geosciences and Geography, University of Helsinki, Helsinki, Finland

Uncovering the mechanisms underlying phytoplankton community assembly remains a major challenge in freshwater ecology. The roles of environmental filtering and spatial processes in shaping phytoplankton metacommunity in Tibetan floodplain ecosystems under various hydrological conditions are still unclear. Here, multivariate statistics and a null model approach were used to compare the spatiotemporal patterns and assembly processes of phytoplankton communities in the river-oxbow lake system of Tibetan Plateau floodplain between non-flood and flood periods. The results showed that phytoplankton communities had significant seasonal and habitat variations, with the seasonal variations being more remarkable. Phytoplankton density, biomass, and alpha diversity were distinctly lower in the flood than non-flood period. The habitat differences (rivers vs. oxbow lakes) in phytoplankton community were less pronounced during the flood than non-flood period, most likely due to the increased hydrological connectivity. There was a significant distance-decay relationship only in lotic phytoplankton communities, and such relationship was stronger in the non-flood than flood period. Variation partitioning and PER-SIMPER analysis showed that the relative role of environmental filtering and spatial processes affecting phytoplankton assemblages varied across hydrological periods, with environmental filtering dominating in the non-flood period and spatial processes in the flood period. These results suggest that the flow regime plays a key role in balancing environmental and spatial factors in shaping phytoplankton communities. This study contributes to a deeper understanding of ecological phenomena in highland floodplains and provides a theoretical basis for floodplain ecosystem maintenance and ecological health management.

KEYWORDS

phytoplankton community, community assembly, oxbow lakes, Tibetan Plateau, flood pulse, hydrological connectivity

1. Introduction

Phytoplankton, as major primary producers, play a vital role in maintaining aquatic ecosystem stability and functioning (Padisák et al., 2006). The mechanisms of phytoplankton metacommunity assembly and maintenance have always been a key issue in aquatic ecology, particularly in lotic and lentic ecosystems (Huszar et al., 2015; Guelzow et al., 2016;

Chaparro et al., 2018). Niche-based (e.g., environmental filtering and biotic interactions) and neutral processes (e.g., spatial processes; namely, mass effects and dispersal limitation) are considered the most important complementary mechanisms driving aquatic community assembly (Heino, 2013; Lima-Mendez et al., 2015; Liu et al., 2015). Niche-based processes emphasize that metacommunities are shaped by deterministic abiotic (e.g., nutrients, light, and temperature) and biotic (e.g., species competition, grazing, and predation) factors that depend upon differences within and among habitat environments and the fitness of their species (Leibold et al., 2004). Concerning neutral processes, dispersal limitation and ecological drift including random births and deaths are considered the dominant stochastic factors responsible for a metacommunity's structure (Beisner et al., 2006; Naselli-Flores and Padisák, 2016).

There are number of ways to quantitatively investigate how environmental filtering and spatial processes impact aquatic metacommunities (Gallego et al., 2014; Heino et al., 2015; Santos et al., 2016). The key to studying stochastic processes in community assembly and biodiversity lies in the measurement of species dispersal, but this is difficult to accomplish in the field simultaneously for multiple taxa. Accordingly, their spatial structure may be used as an effective proxy for stochastic effects such as dispersal (Beisner et al., 2006; Lindström and Langenheder, 2012; Heino and Tolonen, 2017). For example, phytoplankton community assembly mechanisms have been studied in marine, river, and lake environments recently. Studies suggest that environmental filtering, rather than spatial processes, predominantly drives the structure of phytoplankton communities (Cottenie, 2005; Zhao et al., 2021). However, such investigations remain limited in river-lake networks in highland floodplains even if they represent one of the most interesting systems to study spatial ecology of algae.

River-lake systems harbor complex biogeochemical variability, with their chemical and hydrological characteristics influenced by seasonality coupled to other factors, such as agriculture, industry, and dam construction (Marshall et al., 2006; Lansac-Tôha et al., 2016). In addition, the spatial structure in terms of topography, geomorphology, and river network morphology will jointly impact community assemblage dynamics in river-lake systems. Normally, dispersal limitation is stronger in lakes than rivers, since lakes are typically located at the edge of the river network and constitute the most isolated areas in the river landscape (Brown and Swan, 2010; Tonkin et al., 2018). By contrast, the mainstream is usually close to the center of a river network and has a high degree of water connectivity, which facilitates the migration, dispersal, and gene exchange of species between habitats, generating a stronger mass effect in rivers than in lakes (Besemer et al., 2013). Furthermore, the potential influencing factors driving metacommunity assembly can vary across hydrological periods (Chaparro et al., 2018; Isabwe et al., 2018). For example, the hydrological connectivity between river and lake habitats in floodplains during the dry season can lead to high community and environmental variability. Environmental filtering may be the dominant factor in community dynamics in the low flow season. During high-flow seasons, flood pulses increase connectivity between habitats, leading to homogenization of communities or environmental conditions, where spatial processes (mass effects) may constructing community dynamics (Li et al., 2022). Currently, there is still lacking of empirical evidence on the mechanisms shaping phytoplankton community in highland floodplains during their non-flood and flood periods.

The White River is one of the largest tributaries in the Yellow River source region on the Tibetan Plateau floodplain in China, where it plays an essential role in the ecological replenishment, security, and stability of the Yellow River (Zhou et al., 2019; Wang et al., 2020). The White River consists of many small tributaries, with typical geomorphic units, namely, oxbow lakes formed due to neck or chute cutoffs via river bank erosion and overflow floods (Leopold and Wolman, 1957). These oxbow lakes, generally U- or Ω - shaped, belong to the abandoned channel and are thus isolated from the main channel (Delhomme et al., 2013). Oxbow lakes are usually divided into three types based on their hydrological connectivity to the main river channel. Lotic lakes are permanently connected to the active channel at both ends, whereas semi-lotic lakes are connected at only the downstream end, and lentic lakes are temporarily connected during high flows (Kobus et al., 2016). Collectively, these differing oxbow lakes provide diverse habitats supporting floodplain biodiversity, in addition to other socialeconomic functions such as fisheries, recreation, and flood control (Acreman et al., 2007).

Irrespective of their type, the hydrological connectivity of oxbow lakes to the river is greatly increased by the flood pulse that occurs during high flow periods (Wang et al., 2020). Some studies have demonstrated the importance of hydrological control for the distribution of plankton communities in other riveroxbow lake systems worldwide (Nabout et al., 2006; Townsend, 2006; Butler et al., 2007; Mihaljević et al., 2009). Isabwe et al. (2018) reported that environmental factors play a more important role than spatial factors in phytoplankton assembly in both dry and wet seasons, although the importance of spatial factors increased during high water level. Devercelli et al. (2016) found that stochastic process to dominate phytoplankton structure in Paraná River floodplain. Yet the phytoplankton community assembly mechanisms of the Tibetan floodplain ecosystem in relation to seasonal hydrological variations are still poorly understood. Here, we explored phytoplankton community structure and assembly processes, along with environmental and spatial gradients, in the White River and its oxbow lakes during non-flood and flood periods. We had two primary questions: (1) Do phytoplankton communities in river-oxbow lake system show distinct spatiotemporal patterns across hydrological periods? (2) To what extent do environmental filtering and spatial processes explain phytoplankton community assembly in the highland river-oxbow lake system during contrasting hydrological periods?

2. Materials and methods

2.1. Study area

The White River Basin (33°00′-33°30′N, 102°00′-103°00′E) is located within the Zoige wetland on the northeastern Tibetan Plateau of China, with a mean elevation >3,500 m a.s.l (Figure 1). The study area lies within the continental cold temperate climate zone, having a mean annual air temperature of 0.7–1.1°C and a mean annual precipitation of 600–700 mm. Approximately 90%

of precipitation is concentrated in the flood period (May to late August) (Wang et al., 2020). The hydrological conditions here differ markedly between non-flood and flood periods: mean monthly runoff ranged from 75.79 m³/s in September 2019 to 166.96 m³/s in June 2020 (based on data from the Tangke Hydrological Station located at the downstream of the White River Supplementary Figure 1).

The White River (270 km) contributes 10–20% of the annual runoff entering the Yellow River (Xiang et al., 2009). As the White River meanders through the Zoige wetland, oxbow lakes commonly form due to frequent meander cutoffs caused by wide valleys in the wetland (Wang et al., 2020). Because of its harsh alpine climate, population density in White River Basin is considerably low, at 5.8 persons/km². Consequently, the aquatic ecosystem is barely impacted by human activities, leaving natural evolution trends intact (Wang et al., 2020). Given its unique environmental and biological conditions, the White River Basin provides a perfect opportunity for examining the spatiotemporal patterns and drivers of phytoplankton metacommunity assembly in a highland river-oxbow lake system.

2.2. Sampling and measurement of environmental variables

Field sampling was carried out in September 2019 (non-flood period) and June 2020 (flood period). In either season, the sampling duration lasted no more than 15 days. Thirty-six sampling points were selected across the White River Basin: 10 in its mainstream, 14 in its tributaries, and 12 in its oxbow lakes (Figure 1). Six subsurface water samples (three for chemical analysis and three for phytoplankton analysis) were collected using 1 L polyethylene bottles at each sampling point, for 432 samples in total.

Environmental variables (seven physical and four chemical parameters) were measured in the field and laboratory. In situ measurements of water temperature (WT), electrical conductivity (Cond), dissolved oxygen (DO), and pH level were taken with an YSI multi-parameter analyzer (YSI Corp., Yellow Spings, OH, USA). Water depth (WD) was measured using a standard tape and flow velocity (V) recorded by a Global Water FP211 direct reading flow meter (Global Water Instrumentation, Sunnyvale, CA, USA). Turbidity (Tur) was measured using a Hach 2100Q portable turbidity meter (Hach, Loveland, CO, USA). Water samples for chemical analysis were stored in ice bags and kept in darkness until moved to the laboratory for chemical analysis. Total phosphorus (TP), total nitrogen (TN), ammonia nitrogen (NH₄-N), and nitrate nitrogen (NO₃-N) concentrations were determined based on the standard methods for surface water environmental quality of China (Wei et al., 1989; Huang et al., 1999).

2.3. Phytoplankton identification and biomass analysis

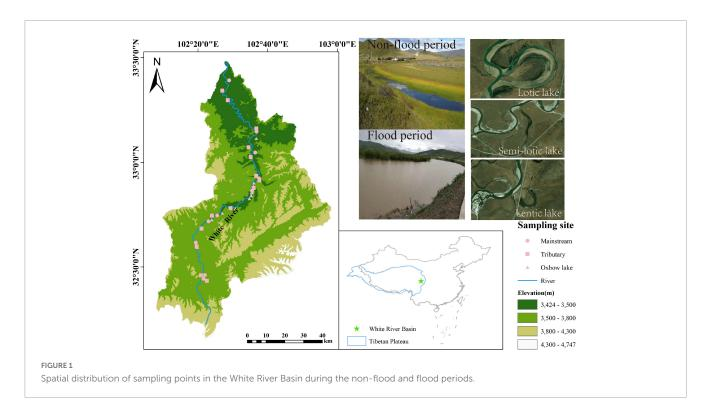
Three water samples were collected (using 1 L polyethylene bottles) at each sampling site and fixed *in situ* with 15 mL of 5% Lugol's iodine solution. After settlement for 48 h, the supernatant

of preserved phytoplankton samples was slowly siphoned with a thin rubber tube, leaving 30 mL of settled phytoplankton and were transferred into 50 mL sample bottles. The polyethylene bottles were rinsed two or three times with the supernatant, and the phytoplankton sample volume was then brought to about 50 ml in the sample bottles. Finally, 1-2 mL of 40% formaldehyde was added to samples for long-term preservation (Ding et al., 2022). A 0.1-mL subsample was transferred to the Sedgewick Rafter counting chamber and phytoplankton density was examined under an inverted microscope (Zeiss, Jena, Germany). We observed 100 random fields at 400× magnification, and each sample was examined three times. For diatoms, permanent slides were prepared following Wu et al. (2021) and inspected with an optical microscope at 1,000× magnification. The identification and quantification of phytoplankton species were according to the methodology described by Hu and Wei (2006) based on the morphological structure and habitat type of phytoplankton. Phytoplankton was identified to the lowest taxonomic level possible. The phytoplankton biomass of each sample was estimated using phytoplankton biovolume. We randomly selected 30-50 individuals of each specie and measured their length, height and diameter according to the most approximate geometric shape to calculate the average biovolume (Hillebrand et al., 1999). The average biovolume and abundance-based results of each species were used to estimate biomass using the conversion factor $(1 \mu m^3 = 1 pg)$ (Wetzel and Likens, 2000).

2.4. Data analysis

Species richness and the Shannon-Wiener index were used to analyze alpha diversity of phytoplankton communities. Oneway repeated-measures analysis of variance (ANOVA) was implemented in the SPSS v25.0 statistic software (IBM, Armonk, NY, USA) to reveal the possible differences in the environmental variables and phytoplankton density, biomass, and alpha diversity between the two hydrological periods and among the three habitat types. Before ANOVAs, we checked the normality of environmental and phytoplankton data and transformed non-normal variables. The permutation multivariate dispersion analysis (PERMDISP) was applied to analyze environmental heterogeneity of the study area between seasons. With respect to beta diversity, the analysis of similarities (ANOSIM) was applied to evaluate the similarities of phytoplankton communities among different habitats in each period. Then the community similarities were visualized by nonmetric multidimensional scaling (NMDS) based on Bray-Curtis dis-similarity matrix. A Venn diagram was used to quantitatively analyze and depict the co-occurrence of phytoplankton species between rivers and oxbow lakes (Lin et al., 2016).

Correlation analysis was conducted using the Euclidean distance (km; straight-line distance between sampling points in two-dimensional space) to determine the distance-decay relationship (DDR) in phytoplankton communities based on Bray-Curtis similarity matrix (calculated as 1-Bray-Curtis dissimilarity) (Jiang et al., 2017). We used phytoplankton abundance data to calculate the matrix. We considered the Euclidean distance as the major component of phytoplankton dispersal that occurred



via aerial and water dispersal. Principal coordinates of neighbor matrices (PCNM) were performed to create spatial factors using the "vegan" package in the R platform v4.0.3 (R Developement Core Team, 2015). Then, distanced-based redundancy analysis (dbRDA) were applied to select the key environmental and spatial variables relating to phytoplankton community. Before analyses, phytoplankton abundance data were Hellinger-transformed. To eliminate collinearity, the environmental variables with a variance inflation factor (VIF) > 20 were removed. The significant environmental and spatial factors were determined based on the forward selection procedure. Variation partitioning analysis (VPA) was applied to quantitatively describe the relative contribution of environmental filtering and spatial processes for phytoplankton community assembly. VPA analysis is widely used to identify the driving processes of metacommunity structure in freshwater studies (e.g., Heino et al., 2014; Niño-García et al., 2016; Isabwe et al., 2018). The total variation in phytoplankton structure was divided into pure environmental (E), pure spatial (S), shred (E∩S), and unexplained (U) fractions. VPA was carried out by using the varpart function from the R package "vegan." In addition, a permutation-based algorithm (PER-SIMPER) (Gibert and Escarguel, 2019) was applied to further explore the first-order processes (i.e., niche- and/or dispersal-based processes) underlying a given set of phytoplankton communities.

3. Results

3.1. Water environmental variables

Most of the water environmental variables tested differed significantly between hydrological periods (P < 0.05; Table 1). The mean concentrations of TN, TP, and NH₄⁺N in the flood

period (0.45, 0.04, and 0.24 mg/L, respectively) were \sim 50% lower than those in the non-flood period (0.94, 0.07, and 0.73 mg/L, respectively; Supplementary Table 1). Conversely, several physical environmental variables, including WD, Tur, and WT, were higher in the flood period; the mean Tur values increased sharply, from 110 NTU in the non-flood period to 347 NTU in the flood period. During both hydrological periods, the mean values for V, WT, Cond, DO, and Tur showed significant differences among the three habitats. Those of V, DO, and Tur were distinctly higher in the mainstream and tributaries than in oxbow lakes. Furthermore, the interaction effects between period and habitat were significant for the TN and $\mathrm{NH_4}^+$ -N concentrations. The results of PERMDISP analysis showed that the environmental heterogeneity was stronger in the non-flood period than in the flood period (Supplementary Figure 2).

3.2. Phytoplankton composition, density, and biomass

Overall, 172 phytoplankton taxa belonging to seven phyla and 79 genera were identified in the study area. These consisted of 94 taxa of Bacillariophyta (54.6%), 44 of Chlorophyta (25.6%), 14 of Cyanophyta (8.1%), 13 of Euglenophyta (7.6%), 4 of Dinophyta (2.3%), 2 of Cryptophtya (1.2%), and 1 of Chrysophyta (0.6%; Supplementary Figure 3). Additionally, the highest richness values were found in the oxbow lakes in both periods, accounting for about 90% of the total taxa numbers in the river-oxbow lake system.

In the non-flood period, total phytoplankton density ranged from 195.71 \times 10⁴ to 237.96 \times 10⁴ cells L⁻¹, and the total biomass ranged from 4.13 to 4.65 mg L⁻¹ among the three habitats (**Figure 2**). In the flood period, the phytoplankton density ranged from 85.63 \times 10⁴ to 103.3 \times 10⁴ cells L⁻¹, and the

TABLE 1 Repeated-measured ANOVA results of water environmental variables in three different habitats of the White River Basin across two hydrological periods.

Variable	F	P-value	Ranking (post-hoc tests or contrast)
Water depth (cm)			
Between-subjects (habitat)	2.09	0.139	
Period	14.46	0.001	Flood period > non-flood period
Period × habitat	0.95	0.397	
Flow velocity (m/s)			
Between-subjects (habitat)	30.85	<0.001	Tributaries, mainstream > oxbow lakes
Period	0	0.993	
Period × habitat	1.47	0.245	
Water temperature	(°C)		
Between-subjects (habitat)	3.40	0.046	Oxbow lakes > mainstream, tributaries
Period	1.39	0.247	
Period × habitat	0.39	0.680	
Conductivity (μ S/c	m)		
Between-subjects (habitat)	3.75	0.034	Tributaries > oxbow lakes, mainstream
Period	15.74	<0.001	flood period > non-flood period
Period × habitat	0.63	0.540	
Dissolved oxygen (r	ng/L)		
Between-subjects (habitat)	6.40	0.005	Mainstream, tributaries > oxbow lakes
Period	27.33	<0.001	Non-flood period > flood period
Period × habitat	0.11	0.90	
рН			
Between-subjects (habitat)	0.52	0.598	
Period	11.47	0.002	Non-flood period > flood period
Period × habitat	0.61	0.550	
Turbidity (NTU)			
Between-subjects (habitat)	6.39	0.005	Mainstream > tributaries > oxbow lakes
Period	27.36	<0.001	Flood period > non-flood period
Period × habitat	0.11	0.898	
Total N (mg/L)			
Between-subjects (habitat)	0.05	0.954	
Period	164.84	<0.001	Non-flood period > flood period
Period × habitat	12.16	<0.001	

(Continued)

TABLE 1 (Continued)

Variable	F	<i>P</i> -value	Ranking (post-hoc tests or contrast)				
NH ₄ +-N (mg/L)							
Between-subjects (habitat)	1.20	0.316					
Period	148.20	<0.001	Non-flood period > flood period				
Period × habitat	5.04	0.012					
NO ₃ ⁻ -N (mg/L)							
Between-subjects (habitat)	2.43	0.104					
Period	1.49	0.231					
Period × habitat	0.06	0.938					
Total P (mg/L)							
Between-subjects (habitat)	2.03	0.147					
Period	39.96	<0.001	Non-flood period > flood period				
Period × habitat	1.67	0.204					

P-values < 0.05 are in bold.

biomass varied between 1.61 and 2.69 mg $\rm L^{-1}$ among the three habitats. The mean cell density and biomass of phytoplankton were significantly higher (P < 0.01) in the non-flood than flood period (Table 2). Additionally, Bacillariophyta was the most dominant phylum present in the mainstream and tributary sites during either hydrological period, accounting for \sim 90% of the total cell density (Supplementary Figure 3). Phytoplankton taxa composition was more uniform in the oxbow lakes, where Chlorophyta accounted for the highest mean proportion (38.3%) of total cell density in both periods, followed by Bacillariophyta (35.9%), Cryptophyta (10.4%), and Cyanophyta (9.8%).

3.3. Alpha and beta diversity of phytoplankton

Mean species richness of phytoplankton in each of the three habitats was significantly higher (P < 0.01) in the non-flood than flood period (Figure 3 and Table 2). Yet it is worth noting that species richness of oxbow lakes was greater in the flood than nonflood period. The mean richness was highest in the mainstream and lowest in oxbow lakes; the mean Shannon-Wiener index was highest in tributaries and lowest in oxbow lakes. In addition, it was found that seven genera-Phacus, Gyrosigma, Spirulina, Anabaenopsis, Nostoc, Strombomonas, Pleodorina—shared between the mainstream and oxbow lakes during the flood period only, all of which were absent in the mainstream during the non-flood period. Based on the genera uniquely shared between the mainstream and oxbow lakes, allochthonous genera (e.g., Phacus and Gyrosigma) from the oxbow lakes potentially accounted for 2.8 and 16.3% of mainstream's total phytoplankton diversity during the non-flood and flood periods, respectively (Supplementary Figure 4).

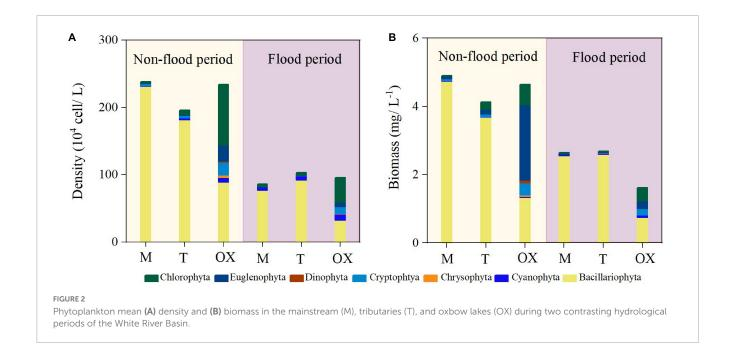


TABLE 2 Repeated-measured ANOVA results of phytoplankton density, biomass, and alpha diversity in different habitats of the White River Basin across two hydrological periods.

Variable	F	P-value	Ranking (post-hoc tests or contrast)
Density (10 ⁴ cells	L ⁻¹)		
Between-subjects (habitat)	0.36	0.702	
Period	7.94	0.008	Non-flood period > flood period
Period × habitat	0.08	0.927	
Biomass (mg L ⁻¹)			
Between-subjects (habitat)	0.31	0.735	
Period	15.48	<0.001	Non-flood period > flood period
Period × habitat	1.05	0.060	
Species richness			
Between-subjects (habitat)	6.15	0.005	Mainstream, tributaries > oxbow lakes
Period	8.67	0.006	Non-flood period > flood period
Period × habitat	16.33	<0.001	
Shannon-Wiener	diversity		
Between-subjects (habitat)	6.21	0.005	Tributaries, mainstream > oxbow lakes
Period	0.13	0.725	
Period × habitat	0.01	0.993	

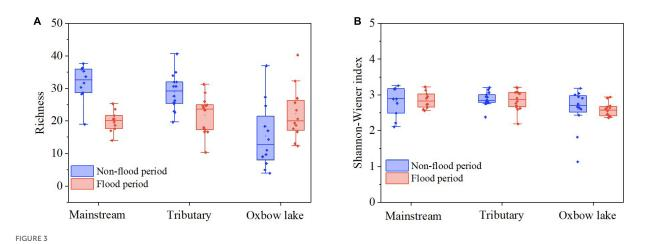
P-values < 0.05 are in bold

The NMDS analysis showed shifts in phytoplankton community composition among seasons and habitats (**Figure 4**), whereas the effects of season (ANOSIM: R = 0.351, P < 0.001) was

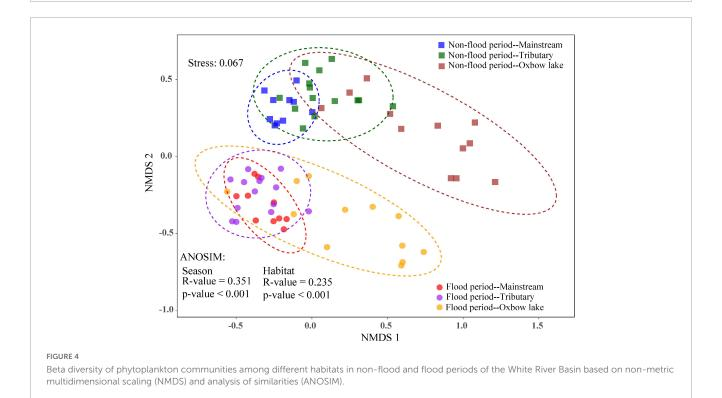
stronger than that of habitat (ANOSIM: R = 0.235, P < 0.001). During the non-flood period, the beta diversity of phytoplankton showed significant difference between the river and the oxbow lakes, with the sample dispersion ellipses well separated between the two groups. By contrast, in the flood period, the sample dispersion ellipses partly overlapped between the river (mainstream and tributaries) and oxbow lake groups. The consistency of the results for beta diversity was confirmed by ANOSIM analysis (Supplementary Table 2). The community-level differences of phytoplankton among the three habitats in the flood period were significant (R = 0.338, P < 0.01), but relatively smaller than in the non-flood period (R = 0.389, P < 0.01). Furthermore, communitylevel differences between rivers and oxbow lake sites were larger in the non-flood period (M vs. OX: R = 0.434, P < 0.01; Tr vs. OX: R = 0.423, P < 0.01) than in the flood period (M vs. OX: R = 0.350, P < 0.01; Tr vs. OX: R = 0.389, P < 0.01; Supplementary Table 2).

3.4. Spatial heterogeneity of phytoplankton communities

The DDRs for phytoplankton community similarity vs. geographic distance in the river groups (mainstream and tributaries) were negative and significant (P < 0.05) in the non-flood period (Figure 5). Moreover, a stronger DDR was found in the mainstream than in the tributaries. The community similarity significantly decreased with geographic distance only in mainstream during the flood period. However, irrespective of the period, community similarity as a function of geographic distance did not yield a significant DDR in oxbow lakes. The results of Mantel tests showed that in non-flood season, both geographical and environmental distance had significant effects on river (mainstream and tributaries) communities, while only environmental distance had significant effects on oxbow lake communities (Supplementary Table 3). In the flood period, only



Alpha diversity of phytoplankton communities in terms of panel (A) species richness and (B) Shannon–Wiener index in different habitats of the White River Basin during two contrasting hydrological periods.



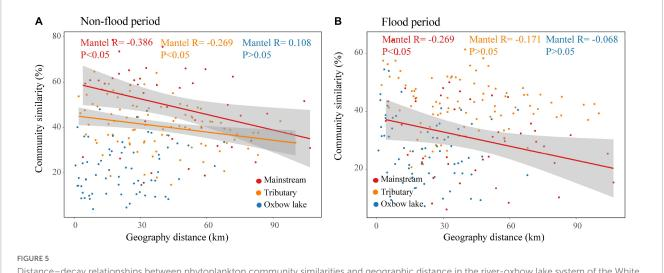
geographical distance had significant influence on mainstream communities.

3.5. Relative role of environmental and spatial factors on phytoplankton community assembly

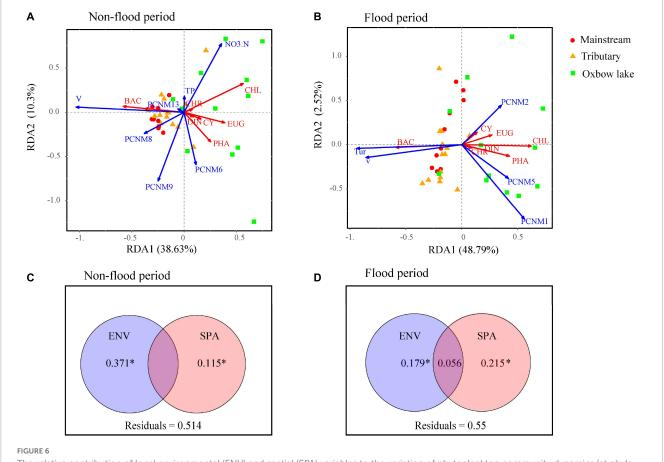
The dbRDA results revealed that during the non-flood period, the phytoplankton community dominated by Bacillariophyta in the mainstream and tributaries was mainly influenced by one environmental variable (V) and three spatial factors (PCNM 8, PCNM 9, and PCNM 13; Figure 6). In the

oxbow lakes, the phytoplankton community dominated by non-Bacillariophyta phyla (i.e., Euglenophyta and Chlorophyta) was primarily influenced by two environmental variables (TP and NO₃⁻-N) and one spatial factor (PCNM 6). In the flood period, the phytoplankton community in river sites was primarily influenced by local environmental variables (V and Tur), while the phytoplankton in oxbow lakes had strong relationships with purely spatial factors (PCNM 1, PCNM 2, and PCNM 5).

The VPA results indicated that compared with spatial factors, environmental variables explained more variance of phytoplankton communities in the non-flood period (Figure 6C). The variation explained by pure environmental variables in the non-flood period (37.1%) surpassed that in the flood period (17.9%), while the explanatory power of pure spatial factors was increased from 11.5%



Distance—decay relationships between phytoplankton community similarities and geographic distance in the river-oxbow lake system of the White River Basin during the (A) non-flood and (B) flood periods.

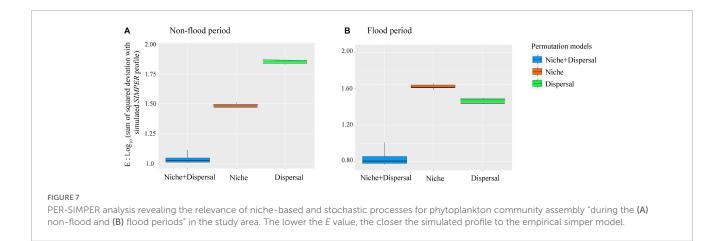


The relative contribution of local environmental (ENV) and spatial (SPA) variables to the variation of phytoplankton community dynamics (at phyla

level) in the river-oxbow lake system of the White River Basin during the (A,C) non-flood and (B,D) flood periods. CYA, Cyanophyta; CHL, Chlorophyta; BAC, Bacillariophyta; EUG, Euglenophyta; CRY, Cryptophyta; CHR, Chrysophyta; EUG, Euglenophyta. Adjusted R^2 values are shown. *P < 0.05 based on 999 permutations.

in the non-flood period to 21.5% in the flood period. In addition, interactions between environmental and spatial factors increased considerably, going from 0 in the non-flood period to 5.6% in the flood period. The PER-SIMPER analysis results also indicated that

niche- and dispersal-based processes jointly shaped phytoplankton communities in both periods (Figure 7). Crucially, the explanatory power of niche-based processes (environmental processes) was greater than that of stochastic processes (spatial processes) in



the non-flood period. However, the influence of spatial processes surpassed environmental processes in the flood period.

4. Discussion

Previous studies on metacommunity dynamics mainly concentrated in snapshot surveys of a single hydrological period, while overlooked the impact of seasonal and hydrological variability for metacommunities, especially for those inhabiting in floodplain systems with high environmental gradients (Chaparro et al., 2018; Isabwe et al., 2018). The present study investigated the spatiotemporal distribution patterns and inferred potential assembly mechanism of phytoplankton communities in the Tibetan Plateau floodplain. This study expected to contribute to a more favorable extrapolation of ecological phenomena and to provide corresponding management and conservation recommendations for Tibetan floodplain ecosystem.

4.1. Assembly processes of phytoplankton communities in river-oxbow lake system of highland floodplain

Recent studies have shown that environmental filtering drives plankton community assembly at different seasons in rivers, estuaries and lakes that are highly disturbed by human activities (Isabwe et al., 2018; Zhou et al., 2021; Shen et al., 2022). However, our results indicated that phytoplankton assembly processes showed obvious seasonal change in the near-natural highland floodplain. Environmental filtering and spatial processes dominated phytoplankton assembly in the non-flood and flood periods, respectively. This finding was further confirmed by the PER-SIMPER analysis. In the study area, the environmental heterogeneity in the non-flood period was higher than that in flood season. Environmental factors such as flow velocity and nutrient concentrations feature divergent patterns of variation between rivers and oxbow lakes (Table 1). In the process of community assembly, the influence of environmental filtering tends to increase with the variability of environmental factors,

thus dominating further in those areas having high habitat heterogeneity (Jackson et al., 2001). An oxbow lake is a stable lentic system, which, together with rivers, forms a mosaic floodplain of unique environmental gradients (Ward, 1998; Wang et al., 2020). More importantly, low hydrological connectivity and runoff in the non-flood period could limit overall habitat availability and quality, perhaps acting as a "natural" environmental filter (Chase, 2007; Liu et al., 2016). Thus, environmental filtration (species ranking paradigm) was the dominant process driving community assembly in non-flood season. In the flood period, the predominant influence of environment filtering diminished, while spatial progresses now exerted a stronger influence upon phytoplankton community in the study area. This shift suggests that increased hydrological connectivity in the river-oxbow lake system enables high-frequency species migration events to occur between multiple local communities, thereby triggering mass effects and reducing dispersal limitation (Bortolini et al., 2017). In the mass effects paradigm, high dispersal rates allow species to colonize non-optimal habitats from optimal habitats, thus mitigating the biological control of environmental selection and ecological drift on communities. Moreover, the wide distribution range of phytoplankton indicates that dispersal limitation has overall only a small influence on spatial turnover in phytoplankton communities during the flood period (Brown and Swan, 2010; Niño-García et al., 2016).

The analysis of DDRs is a powerful method to detect species dispersal-driven dynamics indirectly from spatial community data (Brown and Swan, 2010). In the present study, we found that phytoplankton communities in the river (mainstream and tributaries) exhibited significant DDRs during the two hydrological periods (Figure 5), consistent with dispersal-driven dynamics. Furthermore, Mantel tests revealed that environmental factors significantly affected the metacommunity dynamics in rivers only during the non-flood season (Supplementary Table 3). This suggest that, in addition to dispersal-driven dynamics, species sorting paradigm was another important factor restricting the dynamics of river communities. Our results were agreeing with Brown and Swan (2010), who reported both dispersal-driven and environmental constraints on mainstream metacommunity structure. Conversely, high flow and hydrological connectively during the flood period promoted connections between river habitats, wakening the impact of environmental constraints on

the community and enabling phytoplankton to be more easily and passively dispersed by water flow (Datry et al., 2016; Chen et al., 2019). Interestingly, there was a lack of significant DDRs for phytoplankton communities in oxbow lakes (Figure 5). The Mantel tests suggest the metacommunity in oxbow lakes would be predominantly structured following the species-sorting paradigm and governed by local environmental variables during the non-flood period (Clarke et al., 2008; Supplementary Table 3).

4.2. Seasonal and spatial variations of phytoplankton community in highland floodplain

Hydrological alterations can lead to temporal changes of organisms in the macrosystem of floodplains, including riverine, and lowland habitats that are connected and interacting at the watershed scale (Townsend, 2006; Butler et al., 2007; Yang et al., 2017). Therefore, alterations in hydrological conditions play an essential role in structuring phytoplankton communities in riveroxbow lake systems (Schemel et al., 2004). As expected, the NMDS results indicated the phytoplankton community composition was distinctly different between seasons and habitats. Several reasons could explain the significant seasonal changes in phytoplankton community. First, the environmental conditions varied drastically between the two periods as shown in Table 1. On the other hand, the phytoplankton communities may undergo the seasonal succession. Furthermore, we found that the habitat difference of phytoplankton lessened in the flood period. This may be because oxbow lakes are isolated from the river channel during the nonflood period, with prevailing characteristics such as low site-to-site connectivity and prolonged water retention time (Isabwe et al., 2018). Consequently, differences in local community composition among habitat types were relatively high. By contrast, during the flood period, oxbow lakes distributed in lowland plains were connected in tandem with the river channel by the flood pulse. This greater hydrological connectivity could accelerate phytoplankton dispersal and allow species to colonize non-optimal habitats from optimal habitats, thereby decreasing phytoplankton beta diversity in the river-oxbow lake system (Jiang et al., 2021). The above findings confirm that hydrological changes coupled to mass effects may drive phytoplankton community assembly in river-oxbow lake systems of highland floodplains (Read et al., 2015; Niño-García et al., 2016; Chaparro et al., 2018).

In addition, we found that phytoplankton density, biomass, and alpha diversity in the river and oxbow lake habitats all markedly decreased from the non-flood to the flood period (Table 2). To explain this phenomenon, we suggest several direct and indirect reasons for it. First, in the flood period, the mean nutrient concentrations decreased sharply, while turbidity increased in all three habitats of the White River Basin compared with those in the non-flood period (Supplementary Table 1). Nutrients play a key role in community dynamics by supporting phytoplankton growth (Muhid et al., 2013; Navas-Parejo et al., 2020), whereas high turbidity usually leads to reductions in euphotic depth and photosynthetically active radiation, which would directly limit phytoplankton growth (Cardoso et al., 2017; Wang et al., 2019). Second, increased stream flows and physical disturbances lead

to phytoplankton washout and density-independent mortality of most phytoplankton species (Cook et al., 2010; Townsend and Douglas, 2017), Third, flooding has a profound influence on the macrophyte structure of the river-oxbow lake system in floodplains (Ibelings et al., 2007; Zhou et al., 2019). During the flood period, massive macrophyte vegetation would absorb a large portion of nutrients and produce allelopathic substances, which could suppress phytoplankton biomass accumulation to a low level by causing nutrient limitations (Gross et al., 2007).

4.3. Ecological implication for health management in highland floodplain ecosystems

There are thousands of oxbow lakes located in the Zoige Basin, together with rivers, providing an important role for biodiversity conservation and regional habitat heterogeneity maintenance in Tibetan Plateau floodplain. Our results showed that the highest richness values were found in oxbow lakes in both seasons (140 in the non-flood and 109 in the flood period). This confirms that oxbow lakes play a vital role for improving overall biodiversity in the highland floodplain system. Furthermore, we found that allochthonous genera (belonging to the phyla Cyanophyta and Chlorophyta) from oxbow lakes in the flood period potentially accounted for 16.3% of the total phytoplankton diversity in the mainstream, a much higher contribution than in the nonflood period (2.8%; Supplementary Figure 4). Generally, aquatic organisms may disperse from "source" sites (mainstream) to "sink" sites (oxbow lakes) along the horizontal direction of water flow. Dai et al. (2020) reported that allochthonous species from the Yangtze River potentially contributed to 25% of the phytoplankton diversity in Lake Taihu during periods of water diversion. Pan et al. (2022) found the coalescence of bacteria in oxbow lakes from mainstream and tributaries increased with increasing hydrological connectivity. However, our results are inconsistent with the previous results. This suggests that oxbow lakes, as water-receiving aquatic ecosystems, may become "source" sites under ephemeral conditions of high hydrological connectivity. Accordingly, the associated mass effects also are indispensable in shaping phytoplankton communities in complex aquatic networks.

However, in the past few decades, the floodplain oxbow lakes in the northeastern Tibetan Plateau have gradually shrunk and degraded into swampy grasslands due to the influence of global warming and human impact (Zhou et al., 2019; Wang et al., 2020). According to our field survey, some shallow oxbow lakes have an average water depth of only 10–15 cm, which could evaporate completely in as little as a week. This also foreshadows the loss of aquatic organisms inhabiting in this habitat and the consequent instability of the ecosystem. Therefore, the relevant management strategy should be required to maintain the oxbow lakes as important habitats for biota in highland floodplains.

5. Conclusion

The present study disentangled the mechanisms driving the spatiotemporal patterns of phytoplankton communities in

a river-oxbow lake system of the Tibetan Plateau floodplain across hydrological periods. The contribution of environmental filtering and spatial processes for phytoplankton community assembly was revealed. We observed distinct phytoplankton community composition between rivers and oxbow lakes in the contrasting hydrological periods. During the flood period, the flood pulse considerably reduced phytoplankton density, biomass, and alpha diversity. The improved hydrological connectivity between rivers and oxbow lakes lessened environmental heterogeneity among different habitats, thus promoting species dispersal and consequently reducing beta diversity. In both hydrological periods, phytoplankton communities in rivers displayed distance-decay patterns, whereas the distance-decay relationships were stronger during the non-flood than flood period. Environmental filtering chiefly governed phytoplankton community structure in the nonflood period, but the most influential environmental factors varied between hydrological periods. In addition, the role of spatial processes was stronger than environmental filtering for phytoplankton in the flood period. In addition to stochastic factors, future ecological studies should consider other explanatory factors (i.e., a wider range of environmental gradients and interspecific interactions).

Data availability statement

The original contributions presented in this study are included in this article/Supplementary material, further inquiries can be directed to the corresponding author.

Author contributions

ZH: formal analysis, writing—original draft, and software. BP: conceptualization, supervision, and writing—review and editing.

JS: writing—review and editing. XinyL: methodology and formal analysis. XingL: data curation and software. YH: data curation and validation. All authors contributed to the article and approved the submitted version.

Funding

This research was supported by the National Natural Science Foundation of China (Nos. 51939009 and 51622901).

Conflict of interest

The authors declare that the research was conducted in the absence of any commercial or financial relationships that could be construed as a potential conflict of interest.

Publisher's note

All claims expressed in this article are solely those of the authors and do not necessarily represent those of their affiliated organizations, or those of the publisher, the editors and the reviewers. Any product that may be evaluated in this article, or claim that may be made by its manufacturer, is not guaranteed or endorsed by the publisher.

Supplementary material

The Supplementary Material for this article can be found online at: https://www.frontiersin.org/articles/10.3389/fmicb.2023. 1122838/full#supplementary-material

References

Acreman, M. C., Fisher, J., Stratford, C. J., Mould, D. J., and Mountford, J. O. (2007). Hydrological science and wetland restoration: Some case studies from Europe. *Hydrol. Earth Syst. Sci.* 11, 158–169. doi: 10.5194/hess-11-158-2007

Beisner, B. E., Peres-Neto, P. R., Lindström, E. S., Barnett, A., and Longhi, M. L. (2006). The role of environmental and spatial processes in structuring lake communities from bacteria to fish. *Ecology* 87, 2985–2991. doi: 10.1890/0012-9658(2006)87[2985:troeas]2.0.co;2

Besemer, K., Singer, G., Quince, C., Bertuzzo, E., Sloan, W., and Battin, T. J. (2013). Headwaters are critical reservoirs of microbial diversity for fluvial networks. *Proc. Biol. Sci.* 280, 20131760. doi: 10.1098/rspb.2013.1760

Bortolini, J. C., Pineda, A., Rodrigues, L. C., Jati, S., and Velho, L. F. M. (2017). Environmental and spatial processes influencing phytoplankton biomass along a reservoirs-river-floodplain lakes gradient: A metacommunity approach. *Freshw. Biol.* 62, 1756–1767. doi: 10.1111/fwb.12986

Brown, B. L., and Swan, C. M. (2010). Dendritic network structure constrains metacommunity properties in riverine ecosystems. *J. Anim. Ecol.* 79, 571–580. doi: 10.1111/j.1365-2656.2010.01668.x

Butler, J., Croome, R., and Rees, G. N. (2007). The composition and importance of the phytoneuston in two floodplain lakes in south-eastern Australia. *Hydrobiologia* 579, 135–145. doi: 10.1007/s10750-006-0397-4

Cardoso, S. J., Nabout, J. C., Farjalla, V. F., Lopes, P. M., Bozelli, R. L., Huszar, V. L. M., et al. (2017). Environmental factors driving phytoplankton taxonomic and

functional diversity in Amazonian flood plain lakes. Hydrobiologia~802,~115-130. doi: 10.1007/s10750-017-3244-x

Chaparro, G., Horváth, Z., O'farrell, I., Ptacnik, R., and Hein, T. (2018). Plankton metacommunities in floodplain wetlands under contrasting hydrological conditions. Freshw. Biol. 63, 380–391. doi: 10.1111/fwb.13076

Chase, J. M. (2007). Drought mediates the importance of stochastic community assembly. *Proc. Natl. Acad. Sci. U.S.A.* 104, 17430–17434. doi: 10.1073/pnas. 0704350104

Chen, W., Ren, K., Isabwe, A., Chen, H., Liu, M., and Yang, J. (2019). Stochastic processes shape microeukaryotic community assembly in a subtropical river across wet and dry seasons. *Microbiome* 7, 1–16. doi: 10.1186/s40168-019-0749-8

Clarke, A., MacNally, R., Bond, N. R., and Lake, P. S. (2008). Macroinvertebrate diversity in headwater streams: A review. Freshw. Biol. 53, 1707–1721. doi: 10.1111/j. 1365-2427.2008.02041.x

Cook, P. L., Holland, D. P., and Longmore, A. R. (2010). Effect of a flood event on the dynamics of phytoplankton and biogeochemistry in a large temperate Australian lagoon. *Limnol. Oceanogr.* 55, 1123–1133. doi: 10.4319/lo.2010.55.3.1123

Cottenie, K. (2005). Integrating environmental and spatial processes in ecological community dynamics. *Ecol. Lett.* 8, 1175–1182. doi: 10.1111/j.1461-0248.2005.00820.x

Dai, J., Wu, S., Wu, X., Lv, X., Sivakumar, B., Wang, F., et al. (2020). Impacts of a large river-to-lake water diversion project on lacustrine phytoplankton communities. *J. Hydrol.* 587:124938. doi: 10.1016/j.jhydrol.2020.124938

- Datry, T., Bonada, N., and Heino, J. (2016). Towards understanding the organisation of metacommunities in highly dynamic ecological systems. *Oikos* 125, 149–159. doi: 10.1111/oik.02922
- Delhomme, C., Alsharif, K. A., and Capece, J. C. (2013). Evolution of the oxbow morphology of the Caloosahatchee River in South Florida. *Appl. Geogr.* 39, 104–117. doi: 10.1016/j.apgeog.2012.12.008
- Devercelli, M., Scarabotti, P., Mayora, G., Schneider, B., and Giri, F. (2016). Unravelling the role of determinism and stochasticity in structuring the phytoplanktonic metacommunity of the Paraná River floodplain. *Hydrobiologia* 764, 139–156. doi: 10.1007/s10750-015-2363-5
- Ding, Y., Li, M., Pan, B., Zhao, G., and Gao, L. (2022). Disentangling the drivers of phytoplankton community composition in a heavily sediment-laden transcontinental river. *J. Environ. Manag.* 302:113939. doi: 10.1016/j.jenvman.2021.113939
- Gallego, I., Davidson, T. A., Jeppesen, E., Pérez-Martinez, C., Fuentes-Rodríguez, F., Juan, M., et al. (2014). Disturbance from pond management obscures local and regional drivers of assemblages of primary producers. *Freshw. Biol.* 59, 1406–1422. doi: 10.1111/fwb.12354
- Gibert, C., and Escarguel, G. (2019). PER-SIMPER—A new tool for inferring community assembly processes from taxon occurrences. *Glob. Ecol. Biogeogr.* 28, 374–385. doi:10.1111/geb.12859
- Gross, E. M., Hilt, S., Lombardo, P., and Mulderij, G. (2007). Searching for allelopathic effects of submerged macrophytes on phytoplankton—state of the art and open questions. *Hydrobiologia* 584, 77–88.
- Guelzow, N., Muijsers, F., Ptacnik, R., and Hillebrand, H. (2016). Functional and structural stability are linked in phytoplankton metacommunities of different connectivity. *Ecography* 39, 1–14. doi: 10.1111/ecog.02458
- Heino, J. (2013). Environmental heterogeneity, dispersal mode, and co-occurrence in stream macroinvertebrates. *Ecol. Evol.* 3, 344–355. doi: 10.1002/ece3.470
- Heino, J., and Tolonen, K. T. (2017). Ecological drivers of multiple facets of beta diversity in a lentic macroinvertebrate metacommunity. *Limnol. Oceanogr.* 62, 2431–2444. doi: 10.1002/lno.10577
- Heino, J., Melo, A. S., Siqueira, T., Soininen, J., Valanko, S., and Bini, L. M. (2015). Metacommunity organisation, spatial extent and dispersal in aquatic systems: Patterns, processes and prospects. *Freshw. Biol.* 60, 845–869. doi: 10.1111/fwb.12533
- Heino, J., Tolkkinen, M., Pirttilä, A. M., Aisala, H., and Mykrä, H. (2014). Microbial diversity and community–environment relationships in boreal streams. *J. Biogeogr.* 41, 2234–2244.
- Hillebrand, H., Dürselen, C. D., Kirschtel, D., Pollingher, U., and Zohary, T. (1999). Biovolume calculation for pelagic and benthic microalgae. *J. Phycol.* 35, 403–424. doi: 10.1046/j.1529-8817.1999.3520403.x
- Hu, H. J., and Wei, Y. X. (2006). Freshwater algae in China (system, classification and ecology). Beijing: Science Press.
- Huang, X. F., Chen, W. M., and Cai, Q. M. (1999). Survey, observation and analysis of lake ecology. Beijing: Standards Press of China.
- Huszar, V. L., Nabout, J. C., Appel, M. O., Santos, J. B., Abe, D. S., and Silva, L. H. (2015). Environmental and not spatial processes (directional and non-directional) shape the phytoplankton composition and functional groups in a large subtropical river basin. *J. Plankton Res.* 37, 1190–1200. doi: 10.1093/plankt/fbv084
- Ibelings, B. W., Portielje, R., Lammens, E. H., Noordhuis, R., van den Berg, M. S., Joosse, W., et al. (2007). Resilience of alternative stable states during the recovery of shallow lakes from eutrophication: Lake Veluwe as a case study. *Ecosystems* 10, 4–16. doi: 10.1007/s10021-006-9009-4
- Isabwe, A., Yang, J., Wang, Y., Liu, L., Chen, H., and Yang, J. (2018). Community assembly processes underlying phytoplankton and bacterioplankton across a hydrologic change in a human-impacted river. *Sci. Total Environ.* 630, 658–667. doi: 10.1016/j.scitotenv.2018.02.210
- Jackson, D. A., Peres-Neto, P. R., and Olden, J. D. (2001). What controls who is where in freshwater fish communities the roles of biotic, abiotic, and spatial factors. *Can. J. Fish. Aquat. Sci.* 58, 157–170. doi: 10.1139/cjfas-58-1-157
- Jiang, X., Xiong, J., and Xie, Z. (2017). Longitudinal and seasonal patterns of macroinvertebrate communities in a large undammed river system in Southwest China. *Quat. Int.* 440, 1–12. doi: 10.1016/j.quaint.2016.07.016
- Jiang, X., Zheng, P., Cao, L., and Pan, B. (2021). Effects of long-term floodplain disconnection on multiple facets of lake fish biodiversity: Decline of alpha diversity leads to a regional differentiation through time. *Sci. Total Environ.* 763, 144177. doi: 10.1016/j.scitotenv.2020.144177
- Kobus, S., Glińska-Lewczuk, K., Sidoruk, M., Skwierawski, A., Obolewski, K., Timofte, C. M., et al. (2016). Effect of hydrological connectivity on physicochemical properties of bottom sediments of floodplain lakes-a case study of the lyna river, Northern Poland. *Environ. Eng. Manag. J.* 15, 1237–1246. doi: 10.30638/eemj.2016.135
- Lansac-Tôha, F. M., Meira, B. R., Segovia, B. T., Lansac-Tôha, F. A., and Velho, L. F. M. (2016). Hydrological connectivity determining metacommunity structure of planktonic heterotrophic flagellates. *Hydrobiologia* 781, 81–94. doi: 10.1007/s10750-016-2824-5

- Leibold, M. A., Holyoak, M., Mouquet, N., Amarasekare, P., Chase, J. M., Hoopes, M. F., et al. (2004). The metacommunity concept: A framework for multi-scale community ecology. *Ecol. Lett.* 7, 601–613. doi: 10.1111/j.1461-0248.2004.00608.x
- Leopold, L. B., and Wolman, M. G. (1957). River channel patterns: Braided, meandering, and straight. Washington, DC: US Government Printing Office.
- Li, Z., Tonkin, J. D., Meng, X., Liu, Z., Zhang, J., Chen, X., et al. (2022). Seasonal variation in the metacommunity structure of benthic macroinvertebrates in a large river-connected floodplain lake. *Ecol. Indic.* 136:108662. doi: 10.1016/j.ecolind.2022. 108662
- Lima-Mendez, G., Faust, K., Henry, N., Decelle, J., Colin, S., Carcillo, F., et al. (2015). Determinants of community structure in the global plankton interactome. *Science* 348:1262073. doi: 10.1126/science.1262073
- Lin, G., Chai, J., Yuan, S., Mai, C., Cai, L., Murphy, R. W., et al. (2016). VennPainter: A tool for the comparison and identification of candidate genes based on Venn diagrams. *PLoS One* 11:e0154315. doi: 10.1371/journal.pone.0154315
- Lindström, E. S., and Langenheder, S. (2012). Local and regional factors influencing bacterial community assembly. *Environ. Microbiol. Rep.* 4, 1–9. doi: 10.1111/j.1758-2229.2011.00257.x
- Liu, L. M., Yang, J., Yu, Z., and Wilkinson, D. M. (2015). The biogeography of abundant and rare bacterioplankton in the lakes and reservoirs of China. *ISME J.* 9, 2068–2077. doi: 10.1038/ismej.2015.29
- Liu, S., Xie, G., Wang, L., Cottenie, K., Liu, D., and Wang, B. (2016). Different roles of environmental variables and spatial factors in structuring stream benthic diatom and macroinvertebrate in Yangtze River Delta, China. *Ecol. Indic.* 61, 602–611. doi: 10.1016/j.ecolind.2015.10.011
- Marshall, J. C., Sheldon, F., Thoms, M., and Choy, S. (2006). The macroinvertebrate fauna of an Australian dryland river: Spatial and temporal patterns and environmental relationships. $\it Mar. Freshw. Res 57, 61–74. doi: 10.1071/MF05021$
- Mihaljević, M., Stević, F., Horvatić, J., and Hackenberger Kutuzović, B. (2009). Dual impact of the flood pulses on the phytoplankton assemblages in a Danubian floodplain lake (Kopački Rit Nature Park, Croatia). *Hydrobiologia* 618, 77–88. doi: 10.1007/s10750-008-9550-6
- Muhid, P., Davis, T. W., Bunn, S. E., and Burford, M. A. (2013). Effects of inorganic nutrients in recycled water on freshwater phytoplankton biomass and composition. *Water Res.* 47, 384–394. doi: 10.1016/j.watres.2012.10.015
- Nabout, J. C., Nogueira, I. D. S., and Oliveira, L. G. (2006). Phytoplankton community of floodplain lakes of the Araguaia River, Brazil, in the rainy and dry seasons. *J. Plankton Res.* 28, 181–193. doi: 10.1093/plankt/fbi111
- Naselli-Flores, L., and Padisák, J. (2016). Blowing in the wind: How many roads can a phytoplankton walk down? A synthesis on phytoplankton biogeography and spatial processes. *Hydrobiologia* 764, 303–313. doi: 10.1007/s10750-015-2519-3
- Navas-Parejo, J. C. C., Corzo, A., and Papaspyroua, S. (2020). Seasonal cycles of phytoplankton biomass and primary production in a tropical temporarily open-closed estuarine lagoon- The effect of an extreme climatic event. *Sci. Total Environ* 723:138014. doi: 10.1016/j.scitotenv.2020.138014
- Niño-García, J. P., Ruiz-González, C., and Del Giorgio, P. A. (2016). Interactions between hydrology and water chemistry shape bacterioplankton biogeography across boreal freshwater networks. *ISME J.* 10, 1755–1766. doi: 10.1038/ismej.2015.226
- Padisák, J., Borics, G., Grigorszky, I., and Soróczki-Pintér, É (2006). Use of phytoplankton assemblages for monitoring ecological status of lakes within the water framework directive: The assemblage index. *Hydrobiologia* 553, 1–14. doi: 10.1007/s10750-005-1393-9
- Pan, B., Liu, X., Chen, Q., Sun, H., Zhao, X., and Huang, Z. (2022). Hydrological connectivity promotes coalescence of bacterial communities in a floodplain. *Front. Microbiol.* 13:971437. doi: 10.3389/fmicb.2022.971437
- R Developement Core Team (2015). R: A language and environment for statistical computing. Vienna: Foundation for Statistical Computing.
- Read, D. S., Gweon, H. S., Bowes, M. J., Newbold, L. K., Field, D., Bailey, M. J., et al. (2015). Catchment-scale biogeography of riverine bacterioplankton. *ISME J.* 9, 516–526. doi: 10.1038/ismej.2014.166
- Santos, J. B. O., Silva, L. H. S., Branco, C. W. C., and Huszar, V. L. M. (2016). The roles of environmental conditions and geographical distances on the species turnover of the whole phytoplankton and zooplankton communities and their subsets in tropical reservoirs. *Hydrobiologia* 764, 171–186. doi: 10.1007/s10750-015-2296-z
- Schemel, L. E., Sommer, T. R., Müller-Solger, A. B., and Harrell, W. C. (2004). Hydrologic variability, water chemistry, and phytoplankton biomass in a large floodplain of the Sacramento River, CA, USA. *Hydrobiologia* 513, 129–139. doi: 10.1023/B:hydr.0000018178.85404.1c
- Shen, Z., Xie, G., Zhang, Y., Yu, B., Shao, K., Gao, G., et al. (2022). Similar assembly mechanisms but distinct co-occurrence patterns of free-living vs. particle-attached bacterial communities across different habitats and seasons in shallow, eutrophic Lake Taihu. *Environ. Pollut.* 314:120305. doi: 10.1016/j.envpol.2022.120305

Tonkin, J. D., Altermatt, F., Finn, D. S., Heino, J., Olden, J. D., Pauls, S. U., et al. (2018). The role of dispersal in river network metacommunities: Patterns, processes, and pathways. *Freshw. Biol.* 63, 141–163. doi: 10.1111/fwb.13037

- Townsend, S. A. (2006). Hydraulic phases, persistent stratification, and phytoplankton in a Tropical Floodplain Lake (Mary River, Northern Australia). *Hydrobiologia* 556, 163–179. doi: 10.1007/s10750-005-0885-y
- Townsend, S. A., and Douglas, M. M. (2017). Discharge-driven flood and seasonal patterns of phytoplankton biomass and composition of an Australian tropical savannah river. *Hydrobiologia* 794, 203–221. doi: 10.1007/s10750-017-3094-6
- Wang, D., Li, Z., Li, Z., Pan, B., Tian, S., and Nie, X. (2020). Environmental gradient relative to oxbow lake-meandering river connectivity in Zoige Basin of the Tibetan Plateau. *Ecol. Eng.* 156:105983. doi: 10.1016/j.ecoleng.2020.105983
- Wang, J., Liu, Q., Zhao, X., Borthwick, A. G., Liu, Y., Chen, Q., et al. (2019). Molecular biogeography of planktonic and benthic diatoms in the Yangtze River. *Microbiome* 7:153. doi: 10.1186/s40168-019-0771-x
- Ward, J. V. (1998). Riverine landscapes: Biodiversity patterns, disturbance regimes, and aquatic conservation. *Biol. Conserv.* 83, 269–278. doi: 10.1016/S0006-3207(97) 00083-9
- Wei, F. S., Kou, H. R., and Hong, S. J. (1989). Methods for the examination of water and wastewater. Beijing: China Environmental Science Press. (in Chinese).
- Wetzel, R. G., and Likens, G. (2000). $\it Limnological analyses$. Berlin: Springer Science & Business Media.

- Wu, N., Zhou, S., Zhang, M., Peng, W., Guo, K., Qu, X., et al. (2021). Spatial and local environmental factors outweigh geo-climatic gradients in structuring taxonomically and trait-based $\beta-$ diversity of benthic algae. *J. Biogeogr.* 48, 1842–1857. doi: 10.1111/jbi.14108
- Xiang, S., Guo, R., Wu, N., and Sun, S. (2009). Current status and future prospects of Zoige Marsh in eastern Qinghai-Tibet Plateau. *Ecol. Eng.* 35, 553–562. doi: 10.1016/j.ecoleng.2008.02.016
- Yang, J. R., Lv, H., Isabwe, A., Liu, L., Yu, X., Chen, H., et al. (2017). Disturbanceinduced phytoplankton regime shifts and recovery of cyanobacteria dominance in two subtropical reservoirs. *Water Res.* 120, 52–63. doi: 10.1016/j.watres.2017.0
- Zhao, Z., Li, H., Sun, Y., Yang, Q., and Fan, J. (2021). Contrasting the assembly of phytoplankton and zooplankton communities in a polluted semi-closed sea: Effects of marine compartments and environmental selection. *Environ. Pollut.* 285:117256. doi: 10.1016/j.envpol.2021.117256
- Zhou, L., Wang, P., Huang, S., Li, Z., Gong, H., Huang, W., et al. (2021). Environmental filtering dominates bacterioplankton community assembly in a highly urbanized estuarine ecosystem. *Environ. Res.* 196:110934. doi: 10.1016/j.envres.2021. 110934
- Zhou, X., Xu, M., Wang, Z., Yu, B., and Shao, X. (2019). Responses of macroinvertebrate assemblages to environmental variations in the river-oxbow lake system of the Zoige wetland (Bai River, Qinghai-Tibet Plateau). *Sci. Total Environ*. 659, 150–160. doi: 10.1016/j.scitotenv.2018.12.310