### Check for updates

### OPEN ACCESS

EDITED BY Maria Cristina Duarte, University of Lisbon, Portugal

REVIEWED BY Sílvia Catarino, University of Lisbon, Portugal Ricardo Grau, Universidad Nacional de Tucumán, Argentina

\*CORRESPONDENCE Ana Patricia Sandoval-Calderon a.p.sandovalcalderon@uu.nl

RECEIVED 22 March 2024 ACCEPTED 26 June 2024 PUBLISHED 25 July 2024

#### CITATION

Sandoval-Calderon AP, van Kuijk M, Hautier Y, Alberto H and Verweij PA (2024) Mining expansion may reduce livestock but facilitate vicuñas recovery in tropical Puna of South America. *Front. Conserv. Sci.* 5:1405392. doi: 10.3389/fcosc.2024.1405392

#### COPYRIGHT

© 2024 Sandoval-Calderon, van Kuijk, Hautier, Alberto and Verweij. This is an open-access article distributed under the terms of the **Creative Commons Attribution License (CC BY)**. The use, distribution or reproduction in other forums is permitted, provided the original author(s) and the copyright owner(s) are credited and that the original publication in this journal is cited, in accordance with accepted academic practice. No use, distribution or reproduction is permitted which does not comply with these terms.

# Mining expansion may reduce livestock but facilitate vicuñas recovery in tropical Puna of South America

# Ana Patricia Sandoval-Calderon<sup>1,2\*</sup>, Marijke van Kuijk<sup>1</sup>, Yann Hautier<sup>1</sup>, Humber Alberto<sup>3</sup> and Pita A. Verweij<sup>4</sup>

<sup>1</sup>Ecology & Biodiversity Group, Department of Biology, Utrecht University, Utrecht, Netherlands, <sup>2</sup>Herbario Nacional de Bolivia (LPB), San Andres University, La Paz, Bolivia, <sup>3</sup>Greater Madidi-Tambopata Landscape Conservation Program, Wildlife Conservation Society Bolivia (WCS-Bolivia), La Paz, Bolivia, <sup>4</sup>Copernicus Institute of Sustainable Development, Utrecht University, Utrecht, Netherlands

High-elevation tropical grasslands in South America are vital for sustaining the livelihoods of indigenous communities, particularly in the Central Andes where herding of both wild and domesticated camelids has been a primary socioeconomic activity for centuries. However, these grasslands are facing challenges due to changes in land use, economic activities, and climate, posing threats to the sustainability of camelid herding. Here, we determine the intricate relationship between land use management and camelid populations of the highlands of Apolobamba National Park in Bolivia. We identified two critical milestones in land use management across the indigenous communities: the creation of the Tierra Comunitaria de Origen (TCO) in 1999 and the expansion of the National Park in 2000. These initiatives collectively resulted in the diversification of livelihood sources by increasing the number of mining concessions and facilitating the management of wild camelids for their wool and fibers, catering to international markets. We found that this diversification of livelihood sources was negatively related to the densities of domesticated camelids across the studied communities. In contrast, the densities of wild camelids populations increased with an increasing number of mining concessions, likely due to local conservation efforts and reduced competition with livestock. Our results indicate a potential shift in land use management strategies and suggest that mining activities encroach upon pastoralism practices within indigenous communities. Understanding the long-term effects of land use changes is essential for providing comprehensive and sustainable land use strategies that will support both grasslands and animal conservation while providing livelihood security in this ecologically sensitive region.

### KEYWORDS

tropical grasslands, indigenous communities, camelid herding, wild camelids, mining concessions, land use strategies

01

# Introduction

Pastoralism is the main traditional socio-economic livelihood in mountainous ecosystems in most of the world (Arzamendia et al., 2021). The livelihoods of many people, particularly in rural areas, depend on the provision of goods and services such as milk, meat, and wool, derived from livestock (Eldridge and Delgado-Baquerizo, 2017). However, current ongoing degradation of grassland ecosystems poses a threat to the livelihoods of local communities (Bengtsson et al., 2019). Sustainable land use approaches are therefore essential to balance grassland conservation and human well-being, especially in marginalized indigenous communities (Rolando et al., 2017). Developing policies that foster such a balance is particularly important in regions where livestock herding maintains the economy and cultural identity of local communities (Anderson et al., 2014).

In the Andes, tropical grasslands cover about 30% of the total area and it is estimated that the livelihoods of 40 million people depend on them (Becker and Bugmann, 2001; Tovar et al., 2013). The pastoral strategies employed vary significantly along the latitudinal gradient. In the northern Andes (high páramos), areas are often not designated for permanent settlement and livestock may graze without supervision (Molinillo and Monasterio, 2002). In contrast, the central and southern Andes (punas) have seen the emergence of permanent settlements by herders, who have tended to exert greater control over grazing patterns for approximately 5000 years (Wheeler, 2012; Mengoni Goñalons, 2008). Notably, herders in the punas have preserved the longstanding tradition of camelid herding, specifically involving domesticated llama (Lama glama) and alpaca (Vicugna pacos). This longstanding history of camelid herding management has enabled central and southern Andean herders to establish institutions, ecological knowledge, and sustainable management practices tailored to the challenging climatic conditions of the Andes (Lindner et al., 2017). Practices such as mobility and transhumance have played a crucial role in allowing pastoralists to adapt to changes in resource availability and climatic conditions, particularly during dry periods (Khazanov, 1994; Yacobaccio, 2014).

The traditional grazing management practices in the central Andean region have helped conserve native grasslands, which are typically characterized by medium-sized to short grasses (Seibert 1994; Sylvester et al., 2014). The conservation of these grasslands has facilitated the presence of the wild vicuña (Vicugna vicugna), one of the most important wild mammal species in the Andes (Karandikar et al., 2023). Indigenous communities have traditionally managed vicuña populations by extracting and selling the wool fiber, which is currently in high demand at international markets (Wildlife Conservation Society, 2023). Widespread declines in vicuña populations have been linked to the expansion of human populations (McLaren et al., 2018). In particular, uncontrolled hunting and increased competition with livestock are the main factors leading to reduced vicuña populations (Lichtenstein and Vila, 2003; Izquierdo et al., 2018). Recently, vicuña populations in the central Andes seem to have remained stable or increased, despite challenges like poaching, diseases and predation by sheepdogs and puma (Arzamendia et al., 2021). This can be attributed to factors including better control of hunting and reduced competition from livestock (Grau and Aide, 2007). Interestingly, competition for food between livestock and vicuñas can be mitigated, especially during the wet season, in grasslands with higher spatial heterogeneity and higher forage plant quality (Mosca Torres and Puig, 2010). However, the longer-term sustainability of vicuña population management might face challenges, because native central Andean grasslands are currently overgrazed by domesticated camelids, leaving less food for wild vicunas (León-Velarde and Quiroz, 2004; Muñoz et al., 2015; Duchicela et al., 2019).

Overgrazing of grasslands in the central Andes typically results on grazing-resistant plant species, which have become dominant as a consequence of intense livestock grazing combined with impacts of climate change and shifts in land use strategies other than grazing (Duchicela et al., 2019; Adams et al., 2022; Sandoval-Calderon et al., 2023). Land use intensification, particularly the abandonment of collective land tenure and traditional herding methods, limits farmers' capability to adapt camelid herding practices. Moreover, the expansion of open-pit gold mining has emerged as a significant activity within indigenous communities across large areas of the Andes region (Achtenberg, 2014; Arzamendia et al., 2014). Increases in mining activities are leading to various environmental impacts and social conflicts. First, mining operations contribute to the depletion of natural resources, notably lowering water quality and quantity upon which agricultural and livestock-based livelihoods depend (Brain, 2017). Second, they result in both population growth in mining communities and the displacement of local residents into cities, or from communal grazing lands onto smaller plots of land, limiting their ability to continue land-based livelihoods. Third, mining operations are introducing new forms of employment, offering temporary higher incomes. Additionally, these changes may enhance social stratification within the community, as some people may perceive wage labor in mining as more contemporary and advanced compared to traditional pastoralism (Brain, 2017; Arzamendia et al., 2021). As a result of these different impacts, increases in mining activities could lead to a decrease in livestock populations due to the depletion of natural resources, displacement of local residents and new forms of employment (Abeledo, 2017). The decrease in livestock populations with increasing mining activities could in turn benefit wild vicuñas populations due to reduced competition for food with livestock as seen in the Argentinean Puna (Izquierdo et al., 2018; Navarro et al., 2023).

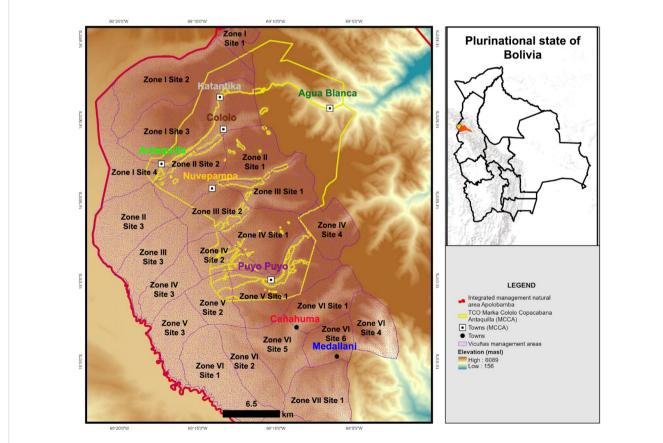
Consequently, collective land tenure, traditional herding methods and traditional institutions are diminishing (Postigo et al., 2008). In most regions of the central Andes, it remains unclear whether these changes in land use management are still safeguarding indigenous livelihoods (Damonte et al., 2016). Recent studies indicate declines in water availability and quality, and in grassland productivity (Damonte et al., 2016), along with biotic homogenization of plant diversity (Sandoval-Calderon et al., 2023). These trends suggest that pastoralist societies may not be able to continue livestock production sustainably. More research detailing the state and impacts of land use strategies in local communities is needed to inform and support more sustainable management of Andean grasslands. Here we analyze changes in land use practices and camelid population within eight indigenous communities located in the highlands of Apolobamba National Park in northwestern Bolivia. First, we identify critical milestones in land use management across the indigenous communities. Second, we determine changes in livestock and wild camelids densities as well as in the number of mining concessions over time. Third, we relate changes in domestic livestock and wild vicuña populations to the number of mining concessions.

# Methodology

### Study area

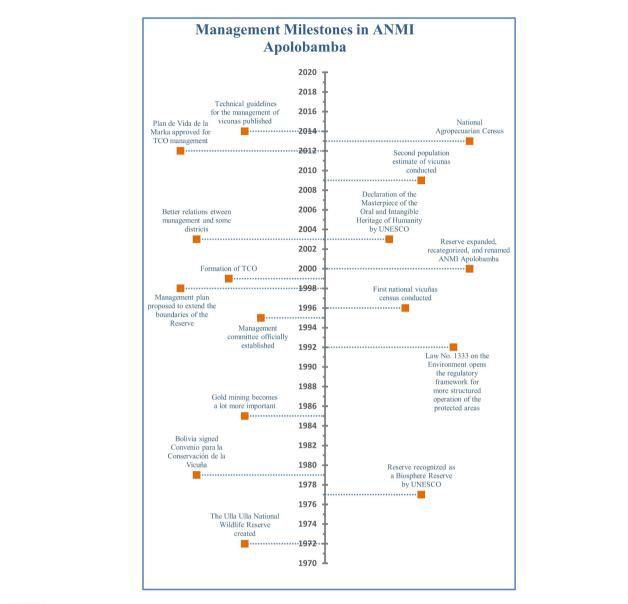
The eight indigenous communities are situated in the high mountains of Apolobamba National Park, located in the northwest Bolivian Andes (Figure 1). Ecologically, this region is classified as wet Puna, situated at elevations ranging from 3,700 to 4,300 m, and characterized by traditional grazing practices (Lentz, 2000). Established in 1972 and expanded in 2000, Apolobamba National Park was created to conserve high-mountain ecosystems and houses one of Bolivia's largest vicuña populations (Servicio Nacional de Áreas Protegidas SERNAP, 2006). Covering approximately 482,742 hectares, with a portion used for camelid herding, the park employs a rotational grazing system where domestic livestock graze in upland pastures during the rainy season and move to valleys and bofedales (wetlands) during the dry season to allow vegetation recovery in upland pastures. Six of the studied communities belong to the Tierra Comunitaria de Origen (TCO) Marka Cololo-Copacabana-Antaquilla (Figure 1) which was created by a constitutional reform in 1994 (Figure 2). This reform recognized indigenous communities' rights, i.e., communities employ autonomous management strategies, transitioning from communal-based to family-based management and are able to take decisions on land management within an official legal framework (Damonte et al., 2016). Conversely, two of the studied communities: Cañahuma and Medallani, maintain communal management strategies outside the TCO framework.

Over the last few decades, mining and its impacts have become increasingly prevalent throughout the Andes, particularly in the Apolobamba region. Individual mining concessions differ in their area, depending on factors such as age of the concession and intensity of the activity, however there is an estimation that 51,61% of the area is currently with active or approved mining activities (Wildlife Conservation Society, 2023). Socioeconomically, mining is vital as it generates development, creates new forms of employment, provides income, and improves the quality of life for families in mining regions (Servicio Nacional de Áreas Protegidas SERNAP, 2006). Consequently, mining has become a priority and a crucial livelihood activity for many families within Apolobamba. However, the



### FIGURE 1

Location of the eight indigenous communities selected for the study. The center of the communities are represented with a squared or circle. Colors of the communities match colors in Table 1 and Figures 3, 4. The boundaries of the Tierra Comunitaria de Origen (TCO) Marka Cololo-Copacabana-Antaquilla within the National Park are outlined in yellow and the Vicuña census zones are delimited in purple.



#### FIGURE 2

Timeline of important management events in Apolobamba National Park history. The most important events for our study regions occurred in the late 1990s and 2000. Information was synthesized from SERNAP (2016) and the management plan -TCO Marka Cololo Copacabana de Antaquilla (2012). TCO, Territorio Comunitaria de Origen, Community Territory; UNESCO, United Nations Educational, Scientific and Cultural Organization; ANMI, Área Natural de Manejo Integrado Apolobamba, Apolobamba Integrated Management Natural Area; SERNAP; Servicio Nacional de Áreas Protegidas, National Service of Protected Areas.

environmental consequences of mining are severe because rudimentary methods are often used. Most of the mining concessions are open-pit mining, which largely affect the grasslands in the area, while only a small percentage of them are located in rock edges. These impacts include landscape alteration, land degradation, water pollution, loss of flora and fauna, air pollution from heavy machinery and open mercury burning, and soil erosion (Servicio Nacional de Áreas Protegidas SERNAP, 2006). Beyond environmental damage, mining has led to other significant issues. The state struggles to control illegal mining activities, and population growth in mining communities has surged due to the return of former migrants. This population increase drives up the costs of goods, services, and basic necessities. Additionally, there are frequent conflicts over land use between communal landholders and mining rights holders, as well as between pastoralists and miners, due to the detrimental effects on grasslands, water sources, and bofedales (Servicio Nacional de Áreas Protegidas SERNAP, 2006).

### Data collection

### Land use strategies

To identify critical milestones in land use management across the indigenous communities, we conducted one participatory workshop in each of the eight indigenous communities between February and April 2019. These workshops provided insights into the main events regarding livestock management and land use strategies, helping us contextualize and understand the varying land use strategies over time. Ethical approval was not required for the studies involving humans because our study was authorized by the local authorities (Benjamín Callancho, Casilla Jilir Apu Mallku Pukina Nation) and the head of protection of ANMI Apolobamba (René Romer Llaves Quisbert). The studies were conducted in accordance with the local legislation and institutional requirements. Written informed consent for participation was not required from the participants or the participants' legal guardians/next of kin in accordance with the national legislation and institutional requirements because the participants part of a training program provided by the Wildlife Conservation Society-Bolivia. This organization has established collaboration agreements that allow for the conduct of workshops and the use of information from monitoring reports.

### Livestock and camelid populations and number of mining concessions

To determine changes over time in animal densities, number of mining concessions and relationships among them, we extracted spatio-temporal (2012-2022) data on livestock herd size and the number of mining concessions from monitoring reports provided by Wildlife Conservation Society in Bolivia (WCS-Bolivia) and data obtained from the national agricultural census in 2013. These reports were performed by field technicians from WCS-Bolivia using standardized interviews with farmers and authorities and focused on changes in livestock, vicuña and mining in the studied communities. WCS did not distinguish between active mines and those with paper approval. Similarly to livestock, we obtained data about wild camelid populations from the official Vicugna vicugna (vicuña) population census (2018-2022). These censuses were carried out by the Regional Association of Vicuña Management Communities Apolobamba (ARCMV Apolobamba) in collaboration with WCS-Bolivia. The census were performed in 18 delineated zones within Apolobamba National Park. We established which of these zones were located within each of the studied indigenous communities and extracted the number of animals for each community (Figure 1). In some cases, one entire indigenous community was covered by two zones. To obtain wild camelid densities, we divided the total number of vicuñas by the grazing area of the census zone for each community for each year (animal unit/hectare).

### Data analysis

First, to provide a visual representation of the temporal livestock management changes and key milestones, we constructed a vertical timeline using Vertex42.com (Figure 2), offering a concise overview of the evolving landscape. Then, we conducted a comprehensive spatio-temporal analysis to investigate changes in livestock density, wild vicuña population density, and the number of mining concessions spanning the period from 2012 to 2022. To identify significant changes, we employed an analysis of covariance (ANCOVA) for each response variable, with a focus on the temporal dimension. We conducted separate analyses for each indigenous community, treating time as the continuous explanatory variable and community as the categorical variable. Next, using linear mixed-effects models with the lme function (Pinheiro and Bates, 2000), we modeled bivariate relationships between livestock density and number of mining concessions and between vicuña population density and the number of mining concessions. We treated community as random effect, allowing both the intercepts and slopes to vary among sites if supported by model selection. All analyses were conducted in R version 4.1.3 (R Core Team, 2023).

# Results

# Management milestones and land use strategies at the Apolobamba national park

Several significant management events (Figure 2) occurred in our study area. Before the Agrarian reform, land was owned by large private landholders. The agrarian reform of 1953 initiated the division of communities into smaller units, forming agrarian unions to access land. In 1995, a formal management committee between communities and the National Service of Protected Areas (SERNAP) was established to foster a more inclusive and participatory management regime. The creation of the TCO (Territorio Comunitaria de Origen, Community Territory) Marka Cololo-Copacabana-Antaquilla occurred in 1999, followed by the park's expansion in 2000. The late 2000s marked the recognition of indigenous rights, prompting a delicate balance between acknowledging indigenous communities and fostering conditions for local actors' participation in management through management committees. Subsequently, management committees delineated management plans in 2006 and 2016, incorporating technical guidelines for the conservation of natural resources, with a specific emphasis on vicuña conservation. These committees consist of representatives selected by each community, ensuring that all community stakeholders are represented. In 2022, the communities of Puyo Puyo, Nuvepampa, Antaquilla, Cololo, Katantitka, and Agua Blanca decided to be reconstituted and form the TCO Marka Cololo-Copacabana-Antaquilla.

# Management differences between the studied indigenous communities

Major management differences among the eight indigenous communities exist (Table 1). Cañahuma and Puyo Puyo have comparable numbers of land surface and inhabitants practicing livestock herding (246 and 251, respectively); yet, Cañahuma has the highest livestock density from all studied sites and Puyo Puyo one of the lowest. Furthermore, Puyo Puyo was identified to be an area with high vicuña grazing and mining pressure. Opposite to this, Cañahuma and Medallani are unaffected by mining and are considered to have preserved more of the "traditional" aspects of management compared to the other studied communities. More specifically, Cañahuma and Medallani make decisions at the collective level, while the other communities make decisions at

### TABLE 1 Management practices across all studied indigenous communities.

Community Name	Antaquilla	Nuvepampa	Puyo Puyo	Agua Blanca	Cololo	Katantika	Cañahuma	Meda Ilani
Color Figures								
Land surface (ha)	2958	14660	13445	7355	8015	4793	10243	1368
Nr. inhabitants *	540	220	540	219	165	86	678	118
Inhabitants density (Inhabitants/ha) *	0.18	0.02	0.04	0.03	0.02	0.14	0.07	0.09
Nr. of inhabitants practicing livestock herding *	142	118	251	32	153	71	246	36
Livestock herd size **	2003	3833	1869	1183	4008	2533	9603*	2040*
Vicuña population size ***	386	1202	3938	NA	877	197	786	968
Livestock density (animals/ha)	0.98	0.55	0.25	0.27	0.66	0.86	1.52	0.96
Vicuña (animals/ha)	0.03	0.29	0.16	NA	0.11	0.07	0.32	0.16
Vicuña census zones	Zone II Site 2	Zone III Site 1-2/ Zone II Sites 1-2	Zone IV Site 1-2/Zone V Sites 1&2	NA	Zone II Sites 1-2	Zone I Sites 1-3	Zone VI Sites 1-5	Zone VI Site 6
Herd rotation & transhumance	No	Yes (reduced)	No	No	Yes (reduced)	No	Yes	Yes
Nr. mining concessions **	5	4	24	8	3	2	0	0
Historic data camelid herding (2012-2022)	Yes	Yes	Yes	Yes	Yes	Yes	No	No
Historic data mining practices (2012-2022)	Yes	Yes	Yes	Yes	Yes	Yes	No	No
Historic data vicuña census (2018-2022)	Yes	Yes	Yes	Yes	Yes	Yes	Yes	Yes

\*Data from the national Population & Agrarian Census 2013.

\*\*Mean value 2012-2022.

\*\*\*Mean values 2018-2022.

Colors match the colors of the communities reported in Figures 1, 3, and 4.

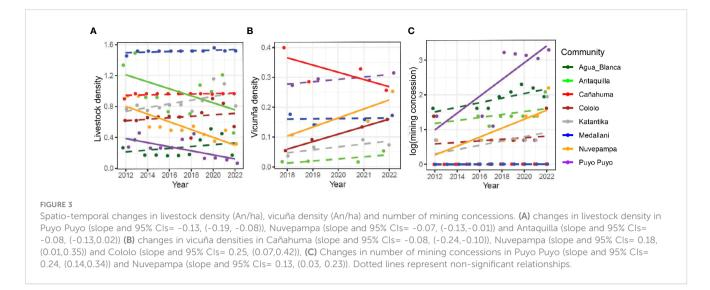
the family level. Next, Cañuhuma and Medallani maintain transhumance. Temporary houses are still common, especially in Cañahuma. The census conducted in 2013 suggests that far more camelids reside in Cañuhuma and Medallani compared to the rest of the study area, which results in more intensively grazed grasslands in these communities.

# Spatio-temporal changes in livestock and wild camelid densities and number of mining concessions

We found that changes in livestock densities over time vary across different communities ( $F_{(7, 72)} = 4.05$ , p <0.001). The indigenous communities of Antaquilla, Nuvepampa, and Puyo Puyo show a significant decline in livestock density between 2012

and 2022. In these communities, the livestock per hectare has roughly halved during the study period (Figure 3A). Conversely, no significant change in livestock densities over time was observed in the remaining five communities. We found a significant variability in the changes in vicuña population densities over the years across the different communities ( $F_{(6, 14)} = 4.156$ , p = 0.01). In the indigenous communities of Nuvepampa and Cololo, the number of vicuñas per hectare more than doubled (Figure 3B). In contrast, the community of Cañahuma experienced a substantial decrease in vicuña density during the same period. No significant changes in vicuña densities over time were found in the other five communities.

Finally, we found that the number of mining concessions over the years marginally varies across different communities ( $F_{(5, 34)} =$ 2.0712, p = 0.09). We observed a significant increase in the number of mining concessions from 2012 to 2022 in the indigenous



communities of Puyo Puyo and Nuvepampa (Figure 3C). In the period 2012-2022, Puyo Puyo acquired or approved twenty-three new mining concessions, while Nuvepampa acquired or approved seven new mining concessions. No significant changes in the number of mining concessions over time were observed in the other six investigated communities.

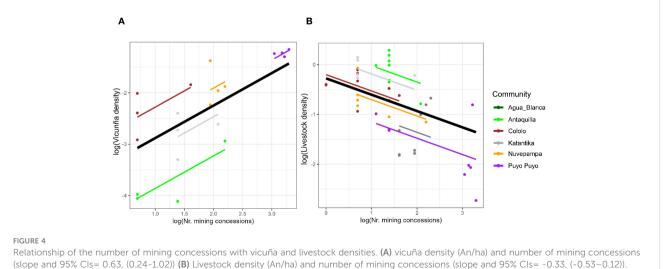
## Relationship between number of mining concessions and livestock densities and vicuña population densities

We found a positive relationship between vicuña densities and mining concessions across the studied communities (Figure 4A). Communities with the highest number of mining concessions have significantly higher vicuña population densities. In contrast we observed a significant decline in livestock densities with an increase in the number of mining concessions (Figure 4B). Livestock density in communities with the highest number of

mining concessions (20-27 mining concessions) is around half of livestock densities compared with communities with lower number of mining concessions.

# Discussion

We investigated the spatio-temporal dynamics of livestock density, vicuña density, and the number of mining concessions as indicators of shifts in management practices within the Apolobamba National Park. We found a shift away from camelid herding as the primary land use activity over the past decade in some of the studied indigenous communities. This shift was substantiated by the negative relationship between livestock density and the increasing mining activities. Furthermore, increasing vicuña density is positively related to the number of mining concessions. Our study suggests that communities experiencing decreases in domestic camelids were also those with significant increases in mining concessions, likely due to ongoing



(slope and 95% CIs= 0.63, (0.24-1.02)) (B) Livestock density (An/ha) and number of mining concessions (slope and 95% CIs= -0.33, (-0.53-0.12)).

mining on previous farming lands. Many households that previously relied on herding have possibly abandoned these practices to work in the mines. The rise in vicuña populations and their management offers a potential sustainable livelihood for the indigenous communities studied. However if not managed well, further expansions of mining concessions could lead to loss of native grasslands on a landscape scale. This is due to the conversion of livestock grazing areas into toxic environments caused by pollutants such as mercury. This situation could create conflicts over land use between communities, miners, and pastoralists.

Contrary to expectations, not all study sites experiencing increased mining activities showed declines in livestock densities. While livestock density notably decreased in three indigenous communities (Antaquilla, Puyo Puyo, and Nuvepampa), the continuity of camelid herding practices in most studied communities may be attributed to Andean pastoralists' capability to cope with environmental and economic changes through livelihood diversification (Mayer, 1989; López-i-Gelats et al., 2015). This suggests that indigenous communities in the central Andes prefer to not heavily rely on a single resource. For example, stakeholders in the National Park are prioritizing vicuña management, i.e., vicuña's wool extraction and commercialization of its fiber to international markets. It is currently preferred over livestock herding and mining expansion (Wildlife Conservation Society, 2023). This could contribute to the quality of life of communities, since vicuñas have one of the most valuable natural fibers in the world (Arzamendia and Vilá, 2015). However, our findings indicate that increases in vicuña populations were evident in only two of the studied indigenous communities and a significant decrease in another community without mining activity (Cañahuma). Thus, despite conservation efforts, vicuña population densities may not be significantly increasing in these regions. A potential explanation is the reported livestock-wildlife interactions in the Andes (Arzamendia and Vilá, 2015). Large livestock often outcompetes native herbivores, contributing to declines in wildlife populations (Laliberte and Ripple, 2004; Gordon et al., 2021). This is caused by a high dietary niche overlap, which augments a degraded state of the vegetation due to prolonged high grazing intensity (Milazzo et al., 2023). Additionally, shared bathing and drinking points increases the chance of disease transmission and could constrain populations of wild herbivores (McLaren et al., 2018). However, vicuñas are also known for persisting in highly segregated habitats suboptimal for livestock (Arzamendia and Vilá, 2015), which may explain their increasing populations in communities with significant decreases in livestock density, as seen in Nuvepampa.

We found that increases in mining activities were related to decreases in livestock densities across indigenous communities with active mining practices. Communities with the highest number of reported mining concessions had the lowest livestock density, suggesting that traditional pastoralism might eventually be replaced as the main productive activity in the studied area. This scenario is likely, given that cooperative-based (small-scale) mining, which is prevalent in Apolobamba, has increased more than fivefold in Bolivia since 2006 (Achtenberg, 2014). Peru and Ecuador have followed similar political-economic trajectories, with a notable rise in smaller-scale mines compared to larger, foreign-run operations (Law, 2012; Brain, 2017). Similar to our findings, in the northern Argentina Puna, a decrease in livestock herding has been associated with an increase in native wild herbivore populations (Navarro et al., 2023). This trend supports current policies to protect native wild herbivores, which could provide income to communities through wool extraction and commercialization. Thus, in Apolobamba National Park, increasing mining could lead to grasslands being grazed primarily by vicuñas, benefiting the grasslands and peatlands by reducing heavy livestock grazing pressure and promoting broader distribution of wild camelids (Navarro et al., 2023). However, the discontinuation of livestock herding could negatively impact biodiversity, as higher grazer diversity is typically linked to higher overall biodiversity.

Significant increases in mining concessions were observed in two indigenous communities, Puyo Puyo and Nuvepampa. This trend may be a response to the relatively low revenues from livestock farming compared to mining, highlighting the economic necessity of Andean farmers to diversify their income sources (Haggblade et al., 2010). Mining provides more jobs to local communities and facilitates the expansion of human settlements into previously untouched areas through the construction of new roads. These expansions positively contribute to the development of productive activities such as tourism, as observed in the Puna region of Argentina (Izquierdo et al., 2018; Navarro et al., 2023). However, mining expansion also poses significant long-term environmental risks. Mining disturbs water availability and contaminates it with mercury, creating inequalities in water distribution and access (Bebbington and Williams, 2008; Acosta et al., 2011; Bebbington et al., 2014; Velásquez-López et al., 2011). Studies in South America and Africa indicate that mercury pollution is rampant in small-scale mining communities (Wagner, 2021; Cordy et al., 2011). In Peru, mercury pollution has affected 48,000 people across 85,301 square kilometers (Fraser, 2016). Contamination of water bodies leads to biodiversity loss, removal of vegetation, soil depletion, and loss of farmland (Mensah and Tuokuu, 2023). Additionally, mining and farming activities often overlap geographically, demanding significant overlapping labor and land (Cuba et al., 2014). Many smallscale miners in the Global South operate informally without proper licenses (Veiga and Marshall, 2019). These illegal activities can cause long-term environmental degradation, as open pits are often not rehabilitated (Moyo Shoko and Mwitwa, 2015). For example, in Ghana, illegal mining, prior to its ban in 2017, degraded 4.4% of the total area of a natural reserve within five years (Boadi et al., 2016). To date, information on the impacts of cooperative mining on local livelihoods in our study area is scarce. Therefore, a comprehensive understanding of how mining affects local community members' livelihoods and well-being in the central Andes is critical for conserving native ecosystems and wildlife within Apolobamba National Park.

Our previous study on the influence of grazing intensity on grassland diversity in the study area indicates that sites with higher

livestock densities exhibit biotic homogenization, with cushion and short-type grasses dominating the functional groups (Sandoval-Calderon et al., 2023). Our current study further reveals that sites maintaining their livestock densities are located in indigenous communities without mining activities, where vicuña population densities are significantly decreasing. Consequently, these communities might struggle to sustain the current numbers of livestock and vicuñas in their grasslands. This situation may be attributed to a decline in rotational herding and transhumance, which is now limited to areas closer to the community due to a lack of quality forage. In contrast, grasslands in communities with an increasing number of mining concessions seem to support higher populations of vicuñas. However, rewilding may not benefit the diversity of plant and macroinvertebrate communities, as found in a study in Argentina (Navarro et al., 2023). In addition, as discussed, livelihood diversification through mining can have significant environmental consequences. Therefore, it is critical to assess alternative livelihood sources besides mining, such as vicuña wool production and management or eco-tourism, which could contribute to the sustainable management of grasslands and improve the quality of life for indigenous communities in Apolobamba National Park.

Changes in land use, particularly regarding mining activities, pose a sensitive issue for indigenous communities, marked by several challenges and nuances reported through participatory workshops. Significant discrepancies often arise between the number of concessions documented on paper and the tangible activities witnessed on the ground. The lack of distinction between active mines and those with only paper approval further complicates efforts to assess the true impact of mining operations. Additionally, the availability and consistency of time series data vary across different variables, making it difficult to establish uniform comparisons. Furthermore, some indigenous communities lack registries for livestock densities, complicating data collection. To understand fully the intricacies and gaps surrounding the interplay between sustainable herding practices in Andean grasslands, biodiversity, and indigenous livelihoods, collaborative studies involving governmental, non-governmental, and academic institutions are necessary.

# Data availability statement

The original contributions presented in the study are publicly available. This data can be found here: GitHub, https://github.com/ AnapSandoval/Tropical-Puna-of-South-America.git.

# **Ethics statement**

Ethical approval was not required for the studies involving humans because our study was authorized by the local authorities (Benjamín Callancho, Casilla Jilir Apu Mallku Pukina Nation) and the head of protection of ANMI Apolobamba (René Romer Llaves Quisbert). The studies were conducted in accordance with the local legislation and institutional requirements. Written informed consent for participation was not required from the participants or the participants' legal guardians/next of kin in accordance with the national legislation and institutional requirements because the participants part of a training program provided by the Wildlife Conservation Society-Bolivia. This organization has established collaboration agreements that allow for the conduct of workshops and the use of information from monitoring reports.

# Author contributions

AS-C: Conceptualization, Data curation, Formal analysis, Funding acquisition, Investigation, Methodology, Project administration, Resources, Software, Supervision, Validation, Visualization, Writing – original draft, Writing – review & editing. MV: Conceptualization, Formal analysis, Supervision, Writing – review & editing. YH: Formal analysis, Writing – review & editing. HA: Investigation, Methodology, Writing – review & editing. PV: Conceptualization, Formal analysis, Investigation, Methodology, Supervision, Writing – review & editing.

# Funding

The author(s) declare financial support was received for the research, authorship, and/or publication of this article. This work was supported by the Schlumberger Foundation.

# Acknowledgments

We are thankful to all the people and the Park Ranger's team that live in the communities where this study took place and the administration of Apolobamba Natural Prak for their kind cooperation. Special thanks go to Bridget Mc Govern for helping with the participatory workshops, the Wildlife Conservation Society- Bolivia and all our field assistants for all the support during the field campaigns in Bolivia. We also thank two reviewers for providing thoughtful and constructive comments, which have led to substantial improvement in this paper.

# Conflict of interest

The authors declare that the research was conducted in the absence of any commercial or financial relationships that could be construed as a potential conflict of interest.

# Publisher's note

All claims expressed in this article are solely those of the authors and do not necessarily represent those of their affiliated organizations, or those of the publisher, the editors and the reviewers. Any product that may be evaluated in this article, or claim that may be made by its manufacturer, is not guaranteed or endorsed by the publisher.

# References

Abeledo, S. (2017). Minería de boratos en la Puna Argentina: participación en la actividad extractiva y su incidencia en el modo de vida local en Santa Rosa de los Pastos Grandes, Provincia de Salta, (Chile: Revista Iberoamericana de Viticultura, Universidad de Santiago de Chile Santiago de Chile) Vol. 3. 139–161.

Achtenberg, E. (2014). "Conflict over new Bolivian law highlights mining sector contradictions," in NACLA Rep. Am. Available at: http://nacla.org/blog/2014/5/9/ conflict-overnew-bolivian-law-highlights-mining-sector-contradictions.

Acosta, J. A., Faz, A., Martínez-Martínez, S., Zornoza, R., Carmona, D. M., and Kabas, S. (2011). Multivariate statistical and GIS-based approach to evaluate heavy metals behavior in mine sites for future reclamation. *J. Geochemical Explor.* 109, 8–17. doi: 10.1016/j.gexpl0.2011.01.004

Adams, J., Samimi, C., Mitterer, C., Bendix, J., and Beck, E. (2022). Comparison of pasture types in the tropical Andes: Species composition, distribution, nutritive value and responses to environmental change. *Basic Appl. Ecol.* 59, 139–150. doi: 10.1016/j.baae.2022.01.005

Anderson, D. M., Estell, R. E., Holechek, J. L., Ivey, S., and Smith, G. B. (2014). Virtual herding for flexible livestock management – a review. *Rangel. J.* 36, 205. doi: 10.1071/RJ13092

Arzamendia, Y., Baldo, J., Rojo, V., Samec, C., and Vilá, B. L. (2014). Manejo de vicuñas silvestres en Santa Catalina, Jujuy: investigadores y pobladores en búsqueda de la sustentabilidad y el buen vivir, (Buenos Aires: Cuadernos del Instituto Nacional de Antropología y Pensamiento Latinoamericano) Vol. 1. 8–23.

Arzamendia, Y., Rojo, V., González, N. M., Baldo, J. L., Zamar, M. I., Lamas, H. E., et al. (2021). The Puna pastoralist system: a coproduced landscape in the central Andes. *Mountain Res. Dev.* 41, 38–49. doi: 10.1659/MRD-JOURNAL-D-21-00023.1

Arzamendia, Y., and Vilá, B. (2015). Vicugna habitat use and interactions with domestic ungulates in Jujuy, Northwest Argentina. *Mammalia* 79, 267–278. doi: 10.1515/mammalia-2013-0135

Bebbington, A., Rogan, J., Cuba, N., and Slack, K. (2014). *Geographies of Conflict: Mapping overlaps between extractive industries and agricultural land uses in Ghana and Peru* (Washington, DC: Oxfam America).

Bebbington, A., and Williams, M. (2008). Water and mining conflicts in Peru. *Mountain Res. Dev.* 28, 190–195. doi: 10.1659/mrd.1039

Becker, A., and Bugmann, H. (2001). "Global Change and Mountain Regions – an IGBP Initiative for Collaborative Research," in *Global Change and Protected Areas.* Eds. G. Visconti, M. Beniston, E. D. Iannorelli and D. Barba (Springer Netherlands, Dordrecht), 3–9. doi: 10.1007/0-306-48051-4\_1

Bengtsson, J., Bullock, J. M., Egoh, B., Everson, C., Everson, T., O'Connor, T., et al. (2019). Grasslands—more important for ecosystem services than you might think. *Ecosphere* 10, e02582. doi: 10.1002/ecs2.2582

Boadi, S., Ayine Nsor, C., Owusu Antobre, O., and Acquah, E. (2016). An analysis of illegal mining on the Offin shelterbelt forest reserve, Ghana: Implications on community livelihood. *J. Sustain. Min.* 15, 115–119. doi: 10.1016/j.jsm.2016.12.001

Brain, K. A. (2017). The impacts of mining on livelihoods in the Andes: A critical overview. *Extractive Industries Soc.* 4, 410–418. doi: 10.1016/j.exis.2017.03.001

Cordy, P., Veiga, M. M., Salih, I., Al-Saadi, S., Console, S., Garcia, O., et al. (2011). Mercury contamination from artisanal gold mining in Antioquia, Colombia: The world's highest per capita mercury pollution. *Sci. Total Environ.* 410–411, 154–160. doi: 10.1016/j.scitotenv.2011.09.006

Cuba, N., Bebbington, A., Rogan, J., and Millones, M. (2014). Extractive industries, livelihoods and natural resource competition: Mapping overlapping claims in Peru and Ghana. *Appl. Geogr.* 54, 250–261. doi: 10.1016/j.apgeog.2014.05.003

Damonte, G., Glave, M., Rodríguez, S., and Ramos, A. (2016). The evolution of collective land tenure regimes in pastoralist societies: lessons from Andean countries. ELLA, Peru. Available at: https://www.ids.ac.uk/publications/the-evolution-of-collective-land-tenure-regimes-in-pastoralist-societies-lessons-from-andean-countries/

Duchicela, S. A., Cuesta, F., Pinto, E., Gosling, W. D., and Young, K. R. (2019). Indicators for assessing tropical alpine rehabilitation practices. *Ecosphere* 10, e02595. doi: 10.1002/ecs2.2595

Eldridge, D. J., and Delgado-Baquerizo, M. (2017). Continental-scale impacts of livestock grazing on ecosystem supporting and regulating services. *Land Degrad. Dev.* 28, 1473–1481. doi: 10.1002/ldr.2668

Fraser, B. (2016). Peru's gold rush raises health fears. *Nature* 534, 10-1038. doi: 10.1038/nature.2016.19999

Gordon, I. J., Manning, A. D., Navarro, L. M., and Rouet-Leduc, J. (2021). Domestic livestock and rewilding: are they mutually exclusive? *Front. Sustain. Food Syst.* 5. doi: 10.3389/fsufs.2021.550410

Grau, H. R., and Aide, T. M. (2007). Are rural-urban migration and sustainable development compatible in mountain systems? *Mountain Res. Dev.* 27, 119–123. doi: 10.1659/mrd.0906

Haggblade, S., Hazell, P., and Reardon, T. (2010). The rural non-farm economy: Prospects for growth and poverty reduction. *World Dev.* 38, 1429–1441. doi: 10.1016/j.worlddev.2009.06.008

Izquierdo, A. E., Grau, H. R., Navarro, C. J., Casagranda, E., Castilla, C., and Grau, A. (2018). Highlands in Transition: urbanization, pastoralism, mining, tourism, and wildlife in the Argentinian Puna. *Mt. Res. Dev.* 38, 390–400. doi: 10.1659/MRD-JOURNAL-D-17-00075.1

Karandikar, H., Donadio, E., Smith, J. A., Bidder, O. R., and Middleton, A. D. (2023). Spatial ecology of the Vicuña (*Lama vicugna*) in a high Andean protected area. *J. Mammalogy* 104, 509–518. doi: 10.1093/jmammal/gyad018

Khazanov, A. M. (1994). Nomads and the Outside World. Second Edition. Ed. W. I. Madison (Madison, WI 53706 USA: University of Wisconsin Press).

Laliberte, A. S., and Ripple, W. J. (2004). Range contractions of north american carnivores and ungulates. *BioScience* 54, 123. doi: 10.1641/0006-3568(2004)054[0123: RCONAC]2.0.CO;2

Law, P. (2012). Artisanal and Small-Scale Gold Mining in Peru: A Blessing or a Curse? (London: Peru Support Group).

Lentz, D. L. (2000). "4. Anthropocentric FoodWebs in the Precolumbian Americas," in *Imperfect balance: landscape transformations in the pre-Columbian Americas*, vol. 2000. Ed. D. L. Lentz (Columbia University Press, New York Chichester, West Sussex), 89–120. doi: 10.7312/lent11156-007

León-Velarde, C. U., and Quiroz, R. A. (2004). "The development of livestock production systems in the Andean region: Implications for smallholder producers," in *WAAP Book of the year 2003* (Wageningen Academic), 233–240.

Lichtenstein, G., and Vila, B. (2003). Vicuña use by Andean communities: An overview. *Mountain Res. Dev.* 23, 198–202. doi: 10.1659/0276-4741(2003)023[0197: VUBACA]2.0.CO;2

Lindner, A., Jost, F., Merino, M. V., Reategui, N., and Pretzsch, J. (2017). Aligning Socio-economic Field Laboratories and Agent Based Models assessing local climate change adaptation measures of Andean farmers. *J. For. Landsc* 2, 7–17. doi: 10.13141/ jflr.v2i1

López-i-Gelats, F., Contreras Paco, J. L., Huilcas Huayra, R., Siguas Robles, O. D., Quispe Peña, E. C., and Bartolomé Filella, J. (2015). Adaptation strategies of Andean pastoralist households to both climate and non-climate changes. *Hum. Ecol.* 43, 267– 282. doi: 10.1007/s10745-015-9731-7

Mayer, E. (1989). Cooperacion y conflicto en la comunidad andina: Zonas de producción y organización social (1. ed.) (Lima, Peru: Inst. de Estudios Peruanos).

McLaren, B. E., MacNearney, D., and Siavichay, C. A. (2018). Livestock and the functional habitat of vicuñas in Ecuador: a new puzzle. *Ecosphere* 9, e02066. doi: 10.1002/ecs2.2066

Mengoni Goñalons, G. L. (2008). Camelids in ancient Andean societies: A review of the zooarchaeological evidence. *Quaternary Int.* 185, 59-68. doi: 10.1016/j.quaint.2007.05.022

Mensah, A. K., and Tuokuu, F. X. D. (2023). Polluting our rivers in search of gold: how sustainable are reforms to stop informal miners from returning to mining sites in Ghana? *Front. Environ. Sci.* 11. doi: 10.3389/fenvs.2023.1154091

Milazzo, F., Francksen, R. M., Abdalla, M., Ravetto Enri, S., Zavattaro, L., Pittarello, M., et al. (2023). An overview of permanent grassland grazing management practices and the impacts on principal soil quality indicators. *Agronomy* 13, 1366. doi: 10.3390/agronomy13051366

Molinillo, M., and Monasterio, M. (2002). Patrones de vegetación y pastoreo en ambientes de páramo. *Ecotropicos* 15, 19-34.

Mosca Torres, M. E., and Puig, S. (2010). Seasonal diet of vicuñas in the Los Andes protected area (Salta, Argentina): Are they optimal foragers? *J. Arid Environments* 74, 450–457. doi: 10.1016/j.jaridenv.2009.10.002

Moyo Shoko, P., and Mwitwa, J. (2015). Socio-economic impact of small scale emerald mining on local community livelihoods in Lufwanyama district. *Int. J. Educ. Res.* 3, 14.

Muñoz, M. A., Faz, A., Acosta, J. A., Martínez-Martínez, S., and Zornoza, R. (2015). Effect of South American grazing camelids on soil fertility and vegetation at the Bolivian Andean grasslands. *Agriculture Ecosyst. Environ.* 207, 203–210. doi: 10.1016/ j.agee.2015.04.005

Navarro, C. J., Carilla, J., Osinaga Acosta, O., Nieto, C., Ovejero, R., and Grau, H. R. (2023). Herbivore rewilding does not promote biodiversity in Argentine Andean peatlands. *Anthropocene* 42, 2213–3054. doi: 10.1016/j.ancene.2023.100382

Pinheiro, J. C., and Bates, D. M. (2000). *Mixed-effects models in S and Splus* (New York: Spinger-Verlag).

Postigo, J. C., Young, K. R., and Crews, K. A. (2008). Change and continuity in a pastoralist community in the high Peruvian andes. *Hum. Ecol.* 36, 535–551. doi: 10.1007/s10745-008-9186-1

R Core Team (2023). R: A Language and Environment for Statistical Computing. (Vienna, Austria).

Rolando, J. L., Turin, C., Ramírez, D. A., Mares, V., Monerris, J., and Quiroz, R. (2017). Key ecosystem services and ecological intensification of agriculture in the tropical high-Andean Puna as affected by land-use and climate changes. *Agriculture Ecosyst. Environ.* 236, 221–233. doi: 10.1016/j.agee.2016.12.010

Sandoval-Calderon, A. P., Soons, M. B., Kuijk, M. V., Verweij, P. A., Barry, K. E., and Hautier, Y. (2023). *Camelid herding may homogenize Andean grassland plant communities* (Authorea). doi: 10.22541/au.170301333.33697977/v1

Seibert, P. (1994). The vegetation of the settlement area of the callawaya people and the ulla-ulla highlands in the Bolivian andes. *Mountain Res. Dev.* 14, 189–211. doi: 10.2307/3673772

SERNAP (2016). Plan de Manejo del Área Natural de Manejo Nacional Integrado Apolobamba: Parte I Diagnóstico y Caracterización. (La Paz, Bolivia).

Servicio Nacional de Áreas Protegidas SERNAP. (2006). Plan de Manejo Área Naturalde Manejo Integrado Nacional Apolobamba. Proyecto ITTO – Conservación Internacional – Proyecto GEF II Banco Mundial – ANMIN Apolobamba (La Paz, Bolivia), 354.

Sylvester, S. P., Sylvester, M. D., and Kessler, M. (2014). Inaccessible ledges as refuges for the natural vegetation of the high Andes. J. vegetation Sci. 25, 1225–1234. doi: 10.1111/jvs.12176

Tovar, C., Arnillas, C. A., and Cuesta, F. (2013). Diverging responses of tropical andean biomes under future climate conditions. *PloS One* 8, e63634. doi: 10.1371/journal.pone.0063634

Veiga, M. M., and Marshall, B. G. (2019). The Colombian artisanal mining sector: Formalization is a heavy burden. *Extractive Industries Soc.* 6, 223–228. doi: 10.1016/ j.exis.2018.11.001

Velásquez-López, P. C., Veiga, M. M., Klein, B., Shandro, J. A., and Hall, K. (2011). Cyanidation of mercury-rich tailings in artisanal and small-scale gold mining: identifying strategies to manage environmental risks in Southern Ecuador. *J. Cleaner Production* 19, 1125–1133. doi: 10.1016/j.jclepro.2010.09.008

Wagner, L. (2021). Organized crime and illegally mined gold in Latin America (Switzerland: Global Initiative against Transnational Organized Crime).

Wheeler, J. C. (2012). South American camelids - past, present and future. J. Camelid Sci. 5, 1-24.

Wildlife Conservation Society (2023). L'inea de base del estado actual de los pastizales y bofedales nativos, ANMIN - ARCMV Apolobamba.

Yacobaccio, H. D. (2014). Pastoreo, movilidad y sequías, (Buenos Aeres. Series Especiales: Cuadernos del Instituto Nacional de Antropología y Pensamiento Latinoamericano) Vol. 2. 113–121.